

# Visitors guide info

Flanders, Belgium | 2008 | € 1.00

B R U G G E

www.brugge.be

## Summery attractions with entrance fee Attractions – Museums - Sights

Archaeology (Bruggemuseum)	IU	
Arentshuis		
Basilica of the Holy Blood		
Battlefields Tour		
Beguinage		
Belfry (Bruggemuseum)	12	
Bicycle rental points	33	
Boat trip Bruges-Damme-Bruges	40	
Boat trips on the mysterious canals		
Boudewijn Seapark Brugge	42	
Brewery De Halve Maan	-21	
Church of Our Lady (Bruggemuseum)	9	
Church of Our Lady (Lissewege)	38	
Choco-Story	13	
City Hall (Bruggemuseum)	9	
City Tour Brugge	27	
Combitickets Bruges Museums		
Diamond Museum Bruges		
Folklore Museum (Bruggemuseum)		
Forum+	8	
Gezelle (Bruggemuseum)		
Groeninge Museum	8	
Gruuthuse (Bruggemuseum)	10	
Guide cycling trips	35	
Guided walking tours	26	
Horse-drawn carriage	27	
Hof Bladelin	25	
Lace Centre	31	
Liberty of Bruges (Bruggemuseum)	9	
Lumina Domestica	13	
Memling in Sint-Jan (Hospital Museum)		
Our Lady of the Pottery (Hospital Museum)	12	
Public Observatory Beisbroek	43	
River Palace Port cruise (Zeebrugge)	39	
Seafront Maritime Theme Park (Zeebrugge)	39	
Saint Saviour's Cathedral	21	
Windmills (Bruggemuseum)	11	

## Index

A Bruges story	4				
10 Irresistible classics!					
Museums	8				
Discover Bruges on foot: walking tours					
Discover Bruges on foot, by boat, horse-drawn					
carriage, minibus	26				
Bruges by bicycle	28				
Made-to-measure cycling in					
Bruges wet- and woodlands	34				
Out in Bruges	36				
Worth a trip!	38				
Tailor-made for kids	42				
Practical information	44				
City map and streetnames					





## Discover the World Heritage City of Bruges with all your senses

Bruges is a city full of fascinating stories. Cultural, artistic, cosmopolitan and above all enigmatic with a blend of influences from the Middle Ages to modern times. The entire historical city centre is a Unesco World Heritage site. Strolling through the medieval network of streets or sauntering along the quiet canals and the green moats you will fall hopelessly in love with its elegant secrecy. Thus an intimate place that is best discovered as a couple. In Winter the dimly lit winding streets and the misty canals can seem even more poetic. As if the city waits for the dark to reveal its best side.

If you map out the strengths of Bruges – no mean feat - you will find culture right at the very top. The city is inundated with cultural events throughout the year: ground-breaking dance routines, fascinating one-man shows, and entertaining city festivals, alternating with exhibitions with an international allure, ... Bruges has it all, and everything within walking distance. The 14 city museums house prestigious collections of works by the Flemish Primitives and contemporary art, archaeological finds, literary treasures and valuable remnants from one of the oldest hospitals in Europe.

Parallel investments in restoration and contemporary architecture have resulted in a captivating townscape with a historic heritage that interacts with the modern Concert Hall, for example. A visit inside will fulfil all promises: the Concert Hall has built up a cast-iron reputation with its innovative programme, but is also cherished as a place for contemporary visual art and as a panoramic vantage point looking out over the city.

Bruges is also a city of places of culinary character, genuine brown bars, trendy lunchtime dens, and famous gourmet restaurants. Ideal before, during and after a trip to the fashionable shops. If you have a real appetite for everything Bruges has to offer, accommodation is available to suit every budget...

Let this visitors guide be an initial guide and then let yourself be carried by the beat of the city.

We and our fellow townsfolk hope you have a wonderful stay.

Jean-Marie Bogaert Alderman for tourism Patrick Moenaert Burgomaster





Bruges as an economic capital city of northwest Europe (1200-1400)

- 1200: first big international annual market in Bruges
- 1245: foundation of the Beguinage
- 1256: first reference to the Holy Blood in Bruges
- 1290: construction of the water hall in the market square, meeting place for merchants
- 1291: first reference to the Procession of the Holy Blood
- 1302: Battle of the Spurs with a strong contribution from Bruges
- 1376-1420: construction of the city hall

## A Bruges story

851	1200	1300	1400	

#### From early settlement to international trading centre (...-1200)

851: oldest reference to the city 862: Baudouin I arrives at the Burg

- 1089: the provost of Bruges' Saint Donation's Church becomes chancellor of Flanders 1127: count Charles the Good is murdered in Saint Donations's Church, first city wall

As early as the 2nd century Bruges was a trading centre. The Gallic-Roman settlement that had become established here kept close trading links with the rest of Gaul and England. Nevertheless, it would be a further seven centuries before the name Brugge (the Dutch name for Bruges), a derivative of the old Norse 'bryggja' or jetty, would crop up for the first time. At that time, the Norsemen there maintained an appropriate low profile. Perhaps the imposing castle, which then stood on the Burg, had something to do with it. Over the centuries Bruges remained the trading centre par excellence.

#### International trading centre

The 11th century was a rather anxious time when Bruges' direct link to the sea threatened to silt up. But the new channel, the Zwin, provided solace and in the 14th century Bruges could proudly call itself the most important trading centre in northwest Europe. A boastful title that the people of Bruges could thank Flemish cloth for in particular. Ter Beurze House, which gave the exchange its name (the Dutch word for exchange is 'beurs'), is the exponent of the monetary and commercial traffic of the time. Despite its typical medieval problems (epidemics, political unrest, social inequality) Bruges remained a thriving city. Around 1350 the walled-in city centre had as many as 40,000 inhabitants. Our cycle route (see page 28) takes you to the age-old city ramparts and on the way shows you lively working-class districts and charming almshouses.

#### The Golden Century of Bruges (1384-1490)

- start of the Burgundian period in Bruges
- 1430: Philip the Good founds the Order of the Golden Fleece 1436: Jan van Eyck paints the first panel painting 'Madonna with canon George van der Paele'
- 1468: Charles the Bold and Margaretha of York marry (Procession of the Golden Tree) 1477: marriage of Maximilian of Austria to Maria of Burgundy
- 1478: birth of Archduke Philip the Beautiful in the Bruges Prinsenhof
- 1482: Maria of Burgundy dies after falling off a horse 1488: Maximilian of Austria is imprisoned in the Craenenburg House (market square)
- 1489: Hans Memling completes the Ursula Shrine (Memling in Sint Jan's Hospital Museum)

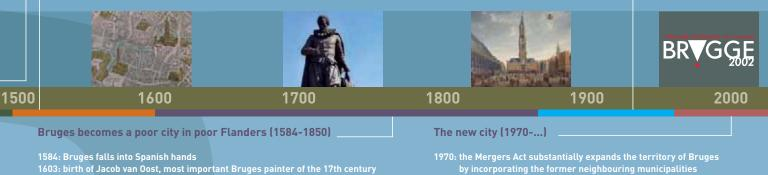
#### The city finds its second wind (1494-1584)

1498: Gerard David completes the diptych 'the Judgement of Cambyses' 1506: the cloth merchant Jan Mouscron buys the Madonna with Child from Michelangelo 1528-1531: lanceloot Blondeel designs the hearth of the Palace of the Liberty of Bruges 1559: Bruges becomes a cathedral city 1562: Marcus Gerards draws the first official city map of Bruges

1578-1584: Bruges rises up against Spain

Provincial city with renewed ambitions (1885-1970)

1887: unveiling of the statue Jan Breydel & Pieter de Coninck (market square) 1892: publication of "Bruges la Morte" by novelist Georges Rodenbach 1902: first exhibition of the Flemish Primitives 1907: official start of Bruges seaport (Zeebrugge) 1914-1918: the First World War spares the city, not the port 1940-1945: the Second World War leaves the city centre practically intact



1656-1659: exile of the English King Charles II in Bruges

1717: foundation of the Academy of Fine Arts, precursor of the Groeninge Museum 1799: demolition of Saint Donation's Cathedral with rearrangement of the Burg 1830: the poet Guido Gezelle sees the light of day

1970: the Mergers Act substantially expands the territory of Bruges by incorporating the former neighbouring municipalities
1985: opening of the new sea lock in Zeebrugge by King Baudouin
2000: city centre becomes a World Heritage Site Euro 2000 (European football championship)

## The Golden Century

In the 15th century, Bruges' Golden Century, business was still good. The Burgundian dynasty settled in the city, new luxury products were produced in abundance and famous painters such as Jan van Eyck and Hans Memling - the great Flemish Primitives - found their creative niche here. The fine arts ruled. Churches, mansions and unique foreign merchant houses were decorated. Bruges seemed unassailable. Walk B (see page 22) allows you to experience this glorious age, and strolling through the former commercial district you will pass the old tollhouses, the former foreign merchant houses and the restored Burghers' Lodge, at that time the meeting point for the upper middle classes.

### The Downturn

The death of Maria of Burgundy heralded a sudden reversal. The relationship between the people of Bruges and the widower, Maximilian of Austria, became sour and the Burgundian court left the city. The international merchants and the great prosperity that they brought with them, followed. The silting up of the coastal region had set in and Bruges started to lose its privileged commercial position. From 1580 onwards, long centuries of wars and changes of power followed. In the mid 19th century Bruges was a poor, impoverished city that had missed the industrial revolution and thus did not have the resources to adapt to the new age. The old network of streets was thus preserved.

#### **Unesco World Heritage**

In 'Bruges la Morte', (1892) by Georges Rodenbach, Bruges was described as a sleepy but nevertheless eniqmatic place. The mysterious intimacy that characterises the city became its greatest asset. Millions of visitors rediscovered Bruges' glittering heritage. In 2000, Unesco promoted the entire historical city centre to a World Heritage Site. Two years later Bruges celebrated a year long festival as the Cultural Capital of Europe. And the rest is history. Walk A (see page 14) lets you discover the city centre and takes you back in time.



## 10 Irresistible Classics!





### on Flemish Primitives (read more on page 8)

Admire the unique and world famous collection of paintings by the Flemish Primitives in the city where they were created. Or choose ground-breaking modern art, moving popular romanticism, or majestic city palaces? The Bruges Museums will serve your needs.

## 02 Bruges canals

(read more on page 27)

Sailing on the canals, the arteries of the city, discover picturesque places, charming bridges and wonderfully beautiful still lifes. The most beautiful places are even more charming when you see them from the water.

## The Beguinage and the Minnewater

(read more on page 19)

Some places are so beautiful that they will reduce you to silence. The Beguinage is just such a place where you will wander around speechless. Its purity can hardly be captured with words. Thus take your time and settle along the romantic Minnewater to enjoy this age old picture.

o4 Church of Our Lady, Belfry, Saint Saviour's Cathedral (read more from page 14)

These three towers determine the Bruges skyline. For centuries the



### The Burg Square and the City Hall (read more on page 9)

The Burg Square is the beating heart of the city. Bruges has been administered for hundreds of years from the 14th century gothic city hall, one of the oldest in the low countries. All this time this remarkable historical building has dominated the majestic square. Nowhere else does the affluence of Bruges come so to life.

## 06 Almshouses

#### (read more on page 20)

Small villages in the city. That is how these medieval residential areas are best described. So many centuries ago they were built as an act of charity. With their picturesque small gardens, whitewashed facades and glorious silence, they are the outstanding places to come for peace and quiet.

## **Bruges city festivals** (read more on page 36)

Musica Antiqua, the rocking Cactus Festival, the swinging Klinkers, the impressive film moments of Cinema Novo: throughout the year the Bruges city festivals create a delightful, infectious and varied ambiance that is impossible to ignore.

## Chocolate

(read more on page 13)

With more than 40 chocolate shops, the chocolate museum Choco-Story, chocolate walks and the chocolate exchange, Bruges has positioned itself as the capital of chocolate. Something that first and foremost must be discovered by tasting them.

## 09 Bruges' Cultural Temples

(read more on page 36)

In Bruges you can experience culture in the best conditions. Whether a classical concert in the contemporary Concert Hall or a ground-breaking performance in the majestic theatre, one of Europe's best preserved city theatres, you will always enjoy an exceptional setting.

## Lissewege, the most beautiful village in Flanders?

*(read more on page 38)* A few kilometres outside Bruges by bicycle is the beautiful polder village of Lissewege. With its delightful





small canal, the renowned abbey barn complex Ter Doest, the white polder houses, the impressive church tower and the extensive meadows, it is not by chance that Lissewege has been nominated as one of the prettiest villages (among many) in Flanders. Lively, charming and a touch nostalgic. Worth the trip!

# Musea Brugge

## www.museabrugge.be

## Museums

With its 14 museum locations, divided over three museum groups, Bruges Museums will fill your cultural appetite. The Flemish Primitives might be the Bruges showpieces, but museum devotees who want more will not be disappointed.

### Important info

#### Closing day:

Bruges museums are closed on Mondays (except Easter Monday and Whit Monday) The City Hall, Liberty of Bruges and the Belfry are however open 7 days a week. All Bruges Museums are closed on 1/1, 25/12 and on Ascension Day (Procession of the Holy Blood) in the afternoon.

#### Reductions:

> groups of at least 15 people
 > youths from 13 to 26 years
 > senior citizens from 60 years

#### Free entry:

> children under 13 years

You can come in up to half an hour before closing time. For Bruggemuseum - Belfry it is up to 45 minutes before closing.

## **Groeninge Museum**

Perhaps the most famous museum in Bruges. Here you can see a varied overview of the history of Belgian plastic arts, with the high point being the world famous Flemish Primitives. In addition you can marvel at the best neoclassical and realistic works from the 18th and 19th century, masterpieces of Flemish expressionism and a variable offering of post-war art.

## Forum+

Modern art, that is what you will see in the Forum+ museum platform of the Concert Hall. The focus is on monographic exhibitions of sculptures, installations, etc. The splendid city view is a particularly nice extra!

## **OPEN >** 9.30 a.m. - 5.00 p.m

CLOSED > Mon PRICE > including Arentshuis, Forum+ [Concert Hall] and audio guide Individual € 8.00 Reduction € 6.00

-----

DIJVER 12 | CENTRE map: E10



OPEN > 9.30 a.m. - 5.00 p.m CLOSED > Mon PRICE > Individual € 3.00 Reduction € 2.50

#### 'T ZAND 34 | CENTRE

map: C10





## Arentshuis

In this elegant 18th-century mansion with its picturesque city garden, the work of the versatile British artist Frank Brangwyn (1867-1956) is on display on the top floor. The ground floor is the setting for temporary plastic art exhibitions.

## Bruggemuseum – City Hall

The Bruges City Hall dates from 1376 and is one of the oldest in the Netherlands. The city has been managed from here for more than 600 years. An absolute visitor's must is the Gothic Hall. With its 19th-century murals and colourfully painted vault it is a splendid work of art. In 2005 the museum was rearranged to make the centuries old relationship between the people and the council clearer.

## Bruggemuseum – Liberty of Bruges

This original stately home, from where the Bruges countryside was managed, dates from 1722-1727. However, the oldest wing dates from the early 16th-century. Today this part houses the city archive and the written memory of Bruges is expertly kept here. You can still take a look at the Renaissance room where the monumental mantelpiece in wood, marble and alabaster is the striking eye-catcher. Designed in the 16th century by Lanceloot Blondeel, and so many centuries later it is still a feast for the eyes!

## Bruggemuseum – Welcome Church of Our Lady

With its 118 metre high brick tower, it is difficult to ignore the Welcome Church of Our Lady. And that is precisely the intention. After all the tower illustrates the workmanship of the Bruges builders. Take a look inside and admire the rich art collection that adorns the church. In addition to the world famous 'Madonna and Child' by Michelangelo, there are also many other paintings, 13thcentury painted sepulchres and the tombs of Maria of Burgundy and Charles the Bold.

OPEN > 9.30 a.m. - 5.00 p.m CLOSED > Mon PRICE > Individual € 3.00 Reduction € 2.50

DIJVER 16 | CENTRE map: E10



**OPEN >** 9.30 a.m. - 5.00 p.m

PRICE > including Bruggemuseum - Liberty of Bruges and audio guide Individual € 2.50 Reduction € 2.00

## BURG 12 | CENTRE

map: F9



OPEN > 9.30 a.m. - 12.30 p.m. & 1.30 p.m. - 5.00 p.m PRICE > including Bruggemuseum - City Hall and audio guide Individual € 2.50 Reduction € 2.00

BURG 11A | CENTRE map: F8



OPEN CHURCH > Mon-Sat: 9.30 a.m. - 4.50 p.m. Sun: 1.30 p.m. - 4.50 p.m. OPEN MUSEUM > Tue-Fri: 9.30 a.m. - 5.00 p.m. Sat: 9.30 a.m. - 4.20 p.m., Sun: 1.30 p.m. - 5.00 p.m. CLOSED > Mon

PRICE > Individual € 2.50 Reductie € 2.00

MARIASTRAAT | CENTRE map: E10



MUSEUM

# Musea Brugge

## www.museabrugge.be

## Bruggemuseum – Gruuthuse

The luxurious city palace of the gentlemen of Gruuthuse welcomes you as if you were a medieval sovereign. The attractions include the splendid tapestries, the five-hundred-year-old kitchen and the unique prayer chapel. There are also many objects that refer to life between the 15th and 19th centuries. From the most commonplace (age-old furniture, kitchenware, ...) to the most bizarre (weapons and even a quillotine). Gruuthuse will be restored in 2008 and access will thus be restricted. The collection comes across more strongly than ever, with all top items neatly gathered on one floor. Reduced entrance fee during the restoration works: Individual: € 4.00 Groups: € 3.00 During temporary exhibitions (Bruges in paint: 23/3-21/9/2008 & The Face of Lace as of November 2008) you pay the normal entrance

## Bruggemuseum – Archaeology

The motto of the archaeology museum is "feel your past beneath your feet", and here you can discover the history of the city through all kinds of activity and search elements. A mix of archaeological finds, replicas and reconstructions shed light on daily life in times gone by in an entertaining way. From living and working, to life and death. An activity corner with archaeological puzzles closes each time period.

## Bruggemuseum – Folklore

The restored and poignant 17th century studios will take you back in time. You wander around a small classroom, a hattery, an old pharmacy, a confectionery, a glassworks and an authentic bedroom interior. Afterwards you can let all these impressions sink in in the pleasant museum pub 'The Black Cat', or you can venture a quick game of petanque in the qarden.

**OPEN >** 9.30 a.m. - 5.00 p.m. **CLOSED >** Mon

PRICE > including Welcome Church

of Our Lady and audio guide Individual € 6.00

Reduction € 5.00

DIJVER 17 | CENTRE

map: E10

OPEN > 9.30 a.m. - 12.30 p.m. & 1.30 p.m. - 5.00 p.m. CLOSED > Mon PRICE > Individual € 2.00 Reduction € 1.50

#### MARIASTRAAT 36A | CENTRE

map: D10



**OPEN >** 9.30 a.m. - 5.00 p.m.

CLOSED > Mon PRICE > including Bruggemuseum -

Gezelle or Bruggemuseum – Mills Individual € 3.00 Reduction € 2.50

BALSTRAAT 43 | CENTRE

map: H7



fee.





Since the construction of the outermost city wall at the end of the 13th century, and up until the 19th century, many mills have graced the city moats of Bruges. Today four proud examples stand at the Kruisvest. The Sint-Janshuis mill (1770) is the only one that still glitters and grinds grain in its original place, together with the Koelewei mill.

## Bruggemuseum – Gezelle

The literary and biographical museum of Guido Gezelle (1830-1899), one of Flanders' most well known poets, has been incorporated into the house where he was born. All kinds of documents and printed matter evoke the life and work of this poet priest. Modern literary presentations give the museum a contemporary vitality. The fine home with its romantic garden is located in a quiet working class district.





## **BRUGES MUSEUMS COMBITICKETS**

WITH COMBI-5 YOU CAN VISIT FIVE MUSEUMS FOR JUST € 15.00, QUARTET GIVES YOU 4 TOP FLEMISH PRIMITIVES LOCATIONS FOR JUST € 14.00, AND WITH THE CYCLO-3 FORMULA YOU CAN CYCLE TO THREE MUSEUMS AND YOU ARE ALSO TREATED TO A FREE DRINK. PRICE € 15.00. CANNOT BE COMBINED WITH OTHER REDUCTIONS. TICKETS CAN BE PURCHASED FROM IN&UIT IN THE CONCERT HALL ON 'T ZAND.

## FLEMISH ART COLLECTION

WITH THE 'FLEMISH ART COLLECTION' COMBITICKET, FOR JUST € 12.00 YOU CAN VISIT THE ROYAL MUSEUM OF FINE ARTS ANTWERP, THE BRUGES GROENINGE MUSEUM AND THE GHENT MUSEUM OF FINE ARTS. YOU CAN BUY TICKETS FROM THE VARIOUS DESKS AND THEY ARE VALID FOR THREE YEARS. FURTHER INFORMATION AVAILABLE FROM WWW.VLAAMSEKUNSTCOLLECTIE.BE

SINT-JANSHUIS MILL > May till Sept: 9.30 a.m. - 12.30 p.m. & 1.30 p.m. - 5.00 p.m. KOELEWEI MILL > July & Aug: 9.30 a.m. - 12.30 p.m. & 1.30 p.m. - 5.00 p.m. CLOSED > Mon

**PRICE >** Individual € 2.00 Reduction € 1.50

**KRUISVEST | CENTRE** map: 16 / map: H4



OPEN > 9.30 a.m. - 12.30 p.m. & 1.30 p.m. - 5.00 p.m. CLOSED > Mon PRICE > Individual € 2.00 Reduction € 1.50

#### ROLWEG 64 | CENTRE

map: 16



## MUSEUM

# Musea Brugge

## www.museabrugge.be

## Bruggemuseum – Belfry

Another important Bruges tower is the Belfry, a good 83 metres high. On the way to the top discover the treasury, an impressive clock mechanism and a carillon with 47 melodious bells. After precisely 366 steps you are rewarded with a breathtaking view of Bruges and its surrounds. A panoramic view that will still be imprinted on your retina days later.

## Hospital Museum – Memling in Sint-Jan

The Sint-Jan's Hospital boasts eight centuries of history. Nuns and monks cared for pilgrims, travellers and the sick there. With an impressive collection of archive material, works of art and medical instruments, you will get to know its rich history in the medieval wards and the church. The museum also has six works by Hans Memling who has a specific connection with this hospital. In addition to the wards you can also visit the Diksmuide attic, the former dormitory, the warden's room and the adjoining pharmacy.

## Hospital Museum – Our Lady of the Pottery

The history of the Our Lady of the Pottery Hospital goes back to the 13th century when nuns cared for pilgrims, travellers and the sick there. Over the years the hospital developed into a modern old people's home and the wards were converted into a museum. The museum contains a rich collection of works of art, convent and religious relics and many healthcare objects. The gothic church with its baroque interior, formerly connected to the wards, is certainly worth a visit.

**OPEN >** 9.30 a.m. - 5.00 p.m. (tickets until 4.15 p.m.) **PRICE >** Individual € 5.00 Reduction € 4.00

MARKT | CENTRE map: E8



**OPEN >** 9.30 a.m. - 5.00 p.m. (Pharmacy: 9.30 a.m. - 11.45 a.m. & 2.00 p.m. - 5.00 p.m.) **CLOSED >** Mon

PRICE > including Hospital Museum

- Our Lady of the Pottery and audio guide Individual € 8.00 Reduction € 6.00

#### MARIASTRAAT 38 | CENTRE map: E10


OPEN > 9.30 a.m. - 12.30 p.m. & 1.30 p.m. - 5.00 p.m. CLOSED > Mon PRICE > Individual € 2.50 Reduction € 2.00

## POTTERIEREI 79 | CENTRE map: G4









## Combination ticket KILL TWO BIRDS WITH ONE STONE

COMBINE A TASTY VISIT TO CHOCO-STORY WITH A DAZZLING LOOK AT THE DIAMOND MUSEUM AND PAY ONLY € 10.00. IF THINGS DO NOT NECESSARILY HAVE TO SPARKLE AND GLISTEN FOR YOU, THEN STICK TO CHOCO-STORY AND LUMINA DOMESTICA AND SAVE JUST AS MUCH, HERE TOO YOU PAY ONLY € 10.00.

COMBITICKETS CAN BE BOUGHT FROM THE MUSEUMS IN QUESTION AND FROM IN&UIT IN THE CONCERT HALL ON 'T ZAND.

## **Bruges Diamond Museum**

#### Private collection

The Bruges Diamond Museum takes you on a fascinating trip through Bruges' extraordinary history as the oldest diamond centre in Europe. You will get to know everything about the mysterious world of diamonds, which today is still one of Belgium's most important export products. See how a diamond is cut at the daily animated diamond show and all your questions will be answered.

**OPEN >** 10.30 a.m. - 5.30 p.m. CLOSED > 24 & 25/12, 1/1, 7-18/1 inclusive

**DIAMOND CUTTING SHOWS >** daily at 12.15 p.m. (present at 12.00 noon)

PRICE MUSEUM VISIT > Individual € 6.00 Groups (+25 people) by appointment € 5.00 PRICE SHOW + MUSEUM > Individual € 9.00 Groups (+25 people) by appointment € 7.50

DIAMANT COCKTAIL > on request

Katelijnestraat 43 | 8000 Bruges Tel. 050/34 20 56 | fax 050/33 63 26 www.diamondmuseum.be | info@diamondmuseum.be

map: E11

18

## Lumina Domestica

#### Private collection

Who invented the light bulb, what does a LED lamp actually do? In the light museum you will get to know how we evolved from the torch and oil lamp to the incandescent bulb and LED. The complete history of interior lighting. In addition, here you can see the largest lamp collection in the world, good for more than 6,000 antiques.

**OPEN >** 10.00 a.m. - 5.00 p.m. **CLOSED >** 24, 25 & 31/12, 1/1, 7-18/1 inclusive

**PRICE >** including Choco-Story Individual € 10.00 Groups € 8.00 Students € 8.00 Senior citizens € 8.00 Children (aged 6 - 12) € 6.00 Wijnzakstraat 2 | Centre 8000 Bruges Tel. & fax 050/61 22 37 www.luminadomestica.be | info@luminadomestica.be map: F7





## **Choco-Story**

#### Private collection

You will have undoubtedly noticed that Bruges has many chocolate shops. If you want to take a closer look at this delicious subject, you can do so in the chocolate museum. You are not only immersed in the finger-licking history of cocoa and chocolate, you can also see how chocolates are made and - certainly just as important - you can try them. High time to gain some new knowledge.

**OPEN >** 10.00 a.m. - 5.00 p.m.

CLOSED > 24, 25 & 31/12, 1/1, 7-18/1 inclusive

**PRICE** >Individual € 6.00 Groups € 5.00 Students € 5.00 Senior citizens € 5.00 Children (6 - 12 years) € 4.00

41

Wijnzakstraat 2 | Centre 8000 Bruges Tel. & fax 050/61 22 37 www.choco-story.be | info@choco-story.be map: F7

FOOT





## Monumental Bruges (5 km)

## **Discover Bruges on foot** Amble along on your sightseeing

It is best to see Bruges on foot. This visitors guide contains two walks, providing one and a half to two hours of walking pleasure. If you are in Bruges for the first time, then take walk A. This walk will take you past the most spectacular monuments and the biggest crowd-pullers in the southern part of the city. Walk B, the northern version, lets you discover the less well known side of Bruges. You walk in the footsteps of international merchants and bankers who did well here up until the 15th century. You will explore the commercial and monetary past of the city and discover foreign merchant houses, patrician homes, bankers houses, inns and the Ter Beurze House, which gave the exchange its Dutch name: "beurs". An international walk through the rich Bruges of the Golden Century.

## Walk A Monumental Bruges = 5 km Walk B Bruges' Golden Century = 3 km

Would you rather be led by someone else? Then take one of the guided walks or tours (see page 26).

» This walk starts at the Concert Hall on 't Zand, but you can join it anywhere.



## **Concert Hall**

't Zand is dominated by the new Concert Hall, the majestic, contemporary and cultural anchor point of the city. For the whole of its life the Concert Hall will be inextricably linked to 2002, when Bruges was proclaimed the Cultural Capital of Europe and the Concert Hall story began. Architects Paul Robbrecht and Hilde Daem took the familiar cityscape into account, but also wanted to give the city an ambitious, contemporary anchor point. The result, 120 metres long, 50 metres wide and 1,295 seats, is a creative tribute to Bruges and its dreams. The Lantern Tower certainly catches the eye, and with its 28 metres and eight floors it towers above 't Zand and houses the Chamber Music Hall. There is always something going on in the Concert Hall, from top international performances to private events. Modern exhibitions are regularly organised in the elevated Forum+ museum platform, and you will also enjoy an unforgettable panoramic city view. On the ground floor you can also book tickets and obtain a detailed programme. (practical info page 36)

THE ADDRESS IS GIVEN AFTER EACH PLACE OF INTEREST.



» You enter the Zuidzandstraat, one of Bruges' many pleasant shopping streets.

£.

## 20 Saint Saviour's Cathedral:

Bruges' oldest parish church (12th - 15th century) guarantees many discoveries. Here you can see the choir stalls, the rood loft with organ, the medieval painted graves, the Brussels tapestries and the rich collection of Flemish paintings (15th - 18th century). The cathedral treasury houses an extremely valuable patrimony with paintings of Dirk Bouts, Hugo van der Goes, Pieter Pourbus, textiles, manuscripts, copper memorial plaques, sculptures and samples of work in precious metals. (practical info page 21)

» Continue your walk and you will automatically come to the Steenstraat.

#### Simon Stevinplein

The Simon Stevinplein was named after the famous Flemish-Dutch scientist Simon Stevin (° Bruges 1548, † The Hague 1620), who was also one of the most important advisors of Prince Maurice of Nassau. His statue graces the middle of the square. Up until the early 19th century the Westvleeshuis stood here, which was used as an abattoir.

» Cross the Simon Stevinplein and go to the left corner in order to walk into the Oude Burg.



## 22 Hof van Watervliet

د Oude Burg 27 Splendidly restored 15th-century building complex.

> » Now take the first street on the right and continue along the Kartuizerinnenstraat.

#### Former Carthusian 10 convent with church (1716) Today the convent church is used as a military chapel.

» Turn left at the end, and via the Wollestraat proceed to the market square (Markt), the beating heart of the city where there is something to experience every day.





## Bruggemuseum -Belfry (and Halles) Markt 7

The grandiose building of the city! Admittedly with its 366 steps the climb is not easy, but once at the top you are rewarded with a breathtaking and unforgettable panoramic view. On the way you pass the former medieval treasury and the 47 melodious bells of the Bruges carillon, good for 27 tonnes of bronze. (practical info page 12)



## 31 Provincial Palace Markt 3

The former West-Flanders Provincial Council used to meet in this neogothic building (1887-1921). Up until the 18th century, the Waterhalle stood proudly here, the covered depot where people worked all out to load and unload goods.

## Jan Breydel & Pieter De Coninck

The two popular heroes of Bruges, who in 1302 (Battle of the Spurs) played a prominent role in the Flemish resistance against French rule, were rewarded with a statue in 1887.

» Continue walking through the Breidelstraat, you then come to the Burg where many historic buildings compete for your attention.

## Proosdij

Bura 3

The 'Provost of Saint Donation's', later the bishop, resided in the baroque Proosdij (1665-1666), indeed Saint Donation's Cathedral used to stand here under the trees of this square. The excavation works for the

construction of the Crowne Plaza Hotel in 1988 revealed the Romanesque choir aisle of the cathedral that was destroyed in 1799. These foundations were stylishly integrated into the cellars of the hotel. Close by, the picture of The Lovers symbolically refers to the many loving couples who got legally married in the nearby City Hall.

## Basilica of the Holy Blood Burg 15

In this mystical double chapel you are below the Romanesque Saint Basilius' Church (1139–1149). The Relic of the Holy Blood is kept and venerated in the neogothic basilica on the first floor, rebuilt in the 19th century. In the treasury of the Holy Blood you can see reliquary, church attire and paintings.

(practical info page 21)

## Bruggemuseum - City Hall Burg 12

The Bruges City Hall is one of the oldest city halls (1376-1420) in the low countries. The first floor contains the famous Gothic Hall with an impressive wooden colourfully painted vault and many historic murals. In the Historic Hall you can see objects, documents and paintings that in one way or another are connected to the history of the city administration. (practical info page 9)

## Old Recorders' House & Bruggemuseum – Liberty of Bruges Burg 11A

This Flemish Renaissance building (1534-1537) was recently restored and colourfully painted again. Just next to it (Burg 11A) is the Bruggemuseum – Liberty of Bruges, which forms part of the old Country House of the Liberty of Bruges. The showpiece here is the splendid oak mantelpiece (1529) with alabaster and frieze to glorify Emperor Charles V. You can also admire some remarkable royal portraits and judicial tableaux.

(practical info page 9)

## **Old Country House of** the Liberty of Bruges Burg 11

This original stately home, from where the countryside around Bruges was administered, dates from 1722-1727 and was the Courthouse from 1795 to 1984. Since 1988 it has been used as the City Administrative Centre

» Leave the Burg via the Blinde Ezelstraat. Do not forget to look up at the ingeniously produced arch between the City Hall and the Former Recorders' House. Over the little bridge you come to the fish market (Vismarkt).



## **35** Fish Market

In this covered complex (1821) fresh sea fish are sold every morning from Tuesday to Saturday.



» Stroll on somewhat further along the fairy-tale Steenhouwersdijk and Groenerei. Notice the growth on the quay walls. On the way you pass two small bridges (Meebrug and Peerdenbrug). Look along the Groenerei at the tastefully restored almshouse 'De Pelikaan'. Now turn around and go back to the fish market to come to the Huidenvettersplein via a narrow opening. Here you will see the former tanners' house (1630 and 1716).

» Wandering further on you come to the Rozenhoedkaai, undoubtedly the most photographed spot of Bruges!

» Continue your walk along the Dijver, a nice peaceful stretch.

## <sup>03</sup> College of Europe

Dijver 11

In this postgraduate educational institution a select group of students of various nationalities take specialised courses on various aspects of the European Union.





## Groeninge Museum Dijver 12

In the Groeninge Museum you can not only see the world famous masterpieces of the Flemish Primitives (Jan van Eyck, Hans Memling, ...) but also a few valuable works of Flemish expressionists. In brief, a complete overview of southern Dutch and Belgian painting, from the 15th to the 20th century.

(practical info page 8)

#### 02 Arentshuis

## Diiver 16

The work of the versatile British artist Frank Brangwyn (1867-1956) is displayed on the top floor of this elegant 18th century mansion with picturesque city garden. The ground floor is the setting for temporary visual art exhibitions.

(practical info page 9)

## 21 Bruggemuseum - Gruuthuse Dijver 17

The luxurious city palace of the gentlemen of Gruuthuse welcomes you as if you were a medieval sovereign. The attractions include the splendid tapestries, the 500-year-old kitchen and the unique prayer chapel. There are also many objects that refer to life between the 15th and 19th centuries. Up until December 2008, the completion date for the restauration, you can see a limited collection at a reduced price. During temporary exhibitions the normal price applies. The exhibition 'Bruges in paint' runs from 23 March to 21 September 2008 inclusive, and from November it is the turn of the grand 'The Face of Lace' exhibition.

(practical info page 10)

#### » Gruuthusestraat

#### Guido Gezelleplein

The Guido Gezelleplein could not of course be without a statue of Bruges' most famous poet priest (1830-1899).

#### » Turn left to go into the Mariastraat.

## Bruggemuseum -Welcome Church of Our Lady

With its 118 metre high brick tower, it is difficult to ignore the Welcome Church of Our Lady. And that is precisely the intention. After all the tower illustrates the workmanship of the Bruges builders. Take a look inside and admire the rich art collection that adorns the church. In addition to the world famous 'Madonna and Child' by Michelangelo, there are also many other paintings, 13th-century painted sepulchres and the tombs of Maria of Burgundy and Charles the Bold. During religious services the church is not accessible for visits. (practical info page 9)

## Bruggemuseum -Archaeology

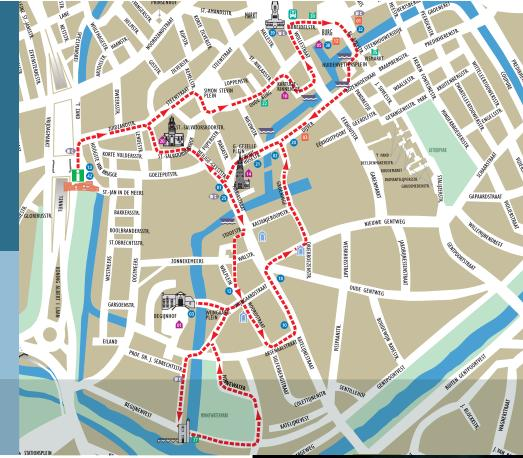
Mariastraat 36A The motto of the archaeology museum is "feel your past beneath your feet", and here you can discover the history of the city through all kinds of activity and search elements. A mix of archaeological finds, replicas and reconstructions shed light on daily life in times gone by in an entertaining way. (practical info page 10)





## By horse and carriage, bus or bicycle TIRED OF WALKING?

THEN TAKE A HORSE-DRAWN CARRIAGE RIDE, A TOURIST MINIBUS RIDE OR HIRE A BICYCLE. THE MARKET SQUARE IS THE CENTRAL STARTING POINT FOR ALL THESE COMFORTABLE ALTERNATIVES. MORE INFO PAGE 26-27.



## Hospital Museum Memling in Sint-Jan Mariastraat 38

The former Sint Jan's Hospital (from the 12th century) boasts eight centuries of history. Nuns and monks cared for pilgrims, travellers and the sick there. With an impressive collection of archive material, works of art and medical instruments, you will get to know its rich history in the medieval wards and the church. The museum also has six masterpieces by Hans Memling, who has a specific connection with this hospital. In addition to the wards you can also visit the Diksmuide attic, the former dormitory, the warden's room and the adjoining 17th-century pharmacy. The Old Sint-Jan Art and Congress Centre has been incorporated into the 19th-century buildings of the hospital, which offers an appropriate infrastructure for congresses and exhibitions.

(practical info page 12)

#### » The Mariastraat becomes the

Katelijnestraat that we will follow for a short while, and we will then turn right once over the water. You are now in the Stoofstraat, the narrowest street in the city, that opens out into the very pleasant Walplein. One of the many hidden treasures of Bruges.

## Brewery De Halve Maan Walplein 26

This age old brewery, which was established around as early as 1546, is the last active city brewery of Bruges. Here everything revolves around the 'Brugse Zot', a lively top fermented beer, made from malt, hop and special yeast. You can try the beer locally. If you want to know more about the production process and the history of the brewery, take a guided tour. (practical info page 21)

» After a short passage through the Wijngaardstraat, the first street on the right after the Walplein, we come to the picturesque Wijngaardplein. Here the horses stop and the swans swim on undisturbed. Neither carriages, boats or tourists can disturb them. In brief, a place to be cherished.

## Beguinage

Although the 'Princely Beguinage of the Vineyard', founded in 1245, is no longer inhabited by beguines but by nuns of the Order of St. Benedictine, in the beguinage you can still get a good picture of how the daily life of the time was. Here you stroll along elegant whitewashed facades through a quiet convent garden. An unforgettable experience! Note, the entrance gate to the beguinage closes for the



night at 6.30 p.m. Through the Minnewaterstraat you come to the park of the same name. (practical info page 21)

## The Minnewater (Lake of Love)

This used to be the mooring place for the 'barges' or canal boats that provided a regular connection between Bruges and Ghent. Today it is an outstanding romantic place, a film set where you play the leading role in your own story.

## 27 Gunpowder Tower

Just next to the bridge over the Minnewater you can see the Gunpowder Tower, a former munitions store.

» Turn back to the Wijngaardstraat and then turn into the Noordstraat.



## De Vos Almshouse (1713)

This almshouse with its remarkable small chapel is one of the many typical almshouses. The old homes were built by craftsmen for their elderly members and widows, or by wellto-do citizens for the needy elderly. The oldest almshouses date from the 14th century. Today just about all almshouses have been restored and modernised and are still occupied. The communal gardens, often with a small chapel and water well, are freely accessible. The almshouses of De Vos (Noordstraat), De Pelikaan (Groene Rei), Zorghe and Schippers (Stijn Streuvelsstraat), the Catholic Convent (Katelijnestraat), De Meulenaere and Sint-Jozef (Nieuwe Gentweg) are among the most beautiful.

» Somewhat further on is the nicely restored 16th-century chimney with oven vault of the former Bogarden monastery.

» Take the first left into the Arsenaalstraat and at the end turn left again to go further along the Katelijnestraat.

## City Academy of Fine Arts and Bogarden Chapel

Katelijnestraat 86

This former chapel of the Bogarden school, once a beguinage for men and later on a 16th-century orphans school, currently houses the City Academy of Fine Arts and the Bruges Cultural Centre. During one of the temporary exhibitions you can admire a varied offering of modern visual arts.

## Bruges Diamond Museum Katelijnestraat 43

Bruges Diamond Museum takes you on a fascinating trip through Bruges' extraordinary history as the oldest Diamond Centre in Europe. You get to know everything about the mysterious world of diamonds. During the daily diamond show you can see how a diamond is cut and all your questions will be answered. (practical info page 13)

» On the corner take the second street on the right and turn into the Nieuwe Gentweg.

## Meulenaere and Sint-Jozef Almshouses

Stop a moment to admire the pretty interior gardens of the Meulenaere (1613) and the Sint-Jozef Almshouses (1674).

» Now take the first street on the left and walk further down the Groeningestraat.

## **Hof Arents**

The Hof Arents houses the sculpture group 'Horsemen of the Apocalypse' (Rik Poot, 1987), an allegoric representation of the worldly horrors of death, war, famine and revolution. Somewhat further on there are many rather more affable things. The Bonifacius bridge is the classic example of Romanticism caught in stone, and thus an excellent setting for many idyllic photos. The type of dream place that romantic films seem to have a monopoly on. » At the end of this romantic trip turn left into the Gruuthusestraat. On the corner take the second street on the right, the Heilige-Geeststraat where you will see the Episcopal Palace, the former 16th-century Hof van Pittem.

» Go left at the end in order to come to the Zuidzandstraat via the Sint-Salvatorskerkhof. Now turn left, walk down the Zuidzandstraat and you end up where you started, on 't Zand.





## practical

## 20 Saint Saviour's Cathedral

**OPEN CHURCH >** Mon: 2.00 p.m. -5.30 p.m. | Thu-Fri: 9.00 a.m. - 12.00 noon & 2.00 p.m. - 5.30 p.m. | Sat: 9.00 a.m. - 12.00 noon & 2.00 p.m. - 3.30 p.m. | Sun: 9.00 a.m. - 10.00 a.m. & 2.00 p.m. - 5.00 p.m.

#### **OPEN TREASURY >**

Sun-Fri: 2.00 p.m. - 5.00 p.m. **PRICE >** Individual € 2.50 Groups, students, juniors € 1.50

Steenstraat | Centre

-----

map: D10

## 03 Beguinage

**OPEN >** 9.30 a.m. - 12.00 noon & 1.45 p.m. - 5.00 p.m. | Sun: 10.45 a.m. - 12.00 p.m. & 1.45 p.m. - 5.00 p.m.

MUSEUM PRICE > Individual € 2.00 Youths, groups € 1.00 Senior citizens € 1.50

Begijnhof 1 | Centre

5,5

map: D11

## **05** Basilica of the Holy Blood

**OPEN TREASURY & BASILICA >** 1/10 - 31/3: 10.00 a.m. - 12.00 noon & 2.00 p.m. - 4.00 p.m. 1/4- 30/9: 9.30 a.m. - 12.00 noon & 2.00 p.m. - 6.00 p.m.

**CLOSED >** Wednesday afternoons (1/10-31/3) On Friday reliquary veneration in the chapel Upper chapel: 10.00 a.m. - 12.00 noon | 2.15 p.m. - 4.00 p.m.

MUSEUM PRICE > Individual € 1.50 Groups € 1.00; -12 FREE

#### Burg 15 | Centre

map: F9

KF.

## 12 Brewery De Halve Maan

#### OPEN | VISITS >

April-September: Continuous from 11.00 a.m. - 4.00 p.m. October-March: 11.00 a.m. and 3.00 p.m.

-----

**PRICE >** Individual € 5.00 (One drink of 'Brugse Zot' included)

INFO > tel 050/33 26 97, fax 050/34 59 35 info@halvemaan.be, www.halvemaan.be

Walplein 26 | Centre

map: E11







## Bruges' Golden Century (3 km)

» This walk starts at the market square (Markt), but you can join it anywhere.

## Bruggemuseum – Belfry (and Halles)

## Markt 7

Sporty types who climb the 366 steps of this Bruges symbol, are rewarded with an unforgettable panoramic view. But you do not necessarily have to climb a mountain to enjoy this medieval grandiose building, once the guardian of the city laws. The melodious carillon of the 47 bronze bells can be heard perfectly well from a cafe terrace!



## 31 Provincial Palace

Today you would hardly imagine that up until the 18th century this was a covered port where people worked hard unloading goods. Only afterwards, between 1887 and 1921, was this neogothic building built where the West-Flanders Provincial Council used to meet.

## Jan Breydel & Pieter De Coninck

No resident of Bruges is so famous as these two popular heroes who played a prominent role in the resistance during the Battle of the

Spurs (1302) when Flanders opposed French rule. They were rewarded with everlasting glory and a statue in Bruges' most prestigious place, the market square (Markt).

» Continue walking via the Vlamingstraat. In the middle ages this was the most important commercial street, many houses have vaulted cellars, which were needed at the time for storing all the goods.

## **Royal City Theatre** Vlamingstraat 29

The Bruges City Theatre (1869), one of the best preserved city theatres in Europe, was thoroughly restored in 2002. Behind the plain, neorenaissance facade is a majestic theatre hall and an eclectic foyer. The historic City Theatre is used by Bruges Cultural Centre as an important platform for contemporary dance, plays and concerts.

*» Turn right before the Royal City* Theatre into the Kraanplein. On the Kraanplein a city crane used to unload sacks and barrels. The crane was manpowered.

» Keep going up to the Sint-Jansplein

#### 41 Choco-Story

Wijnzakstraat 2

On the corner of the Sint-Jansstraat and the Wijnzakstraat is the chocolate museum. Here you are not only immersed in the finger-licking history of cocoa and chocolate, you also see how chocolates are made and you can try many of them. The same premises also house the light museum.

#### 43 Lumina Domestica

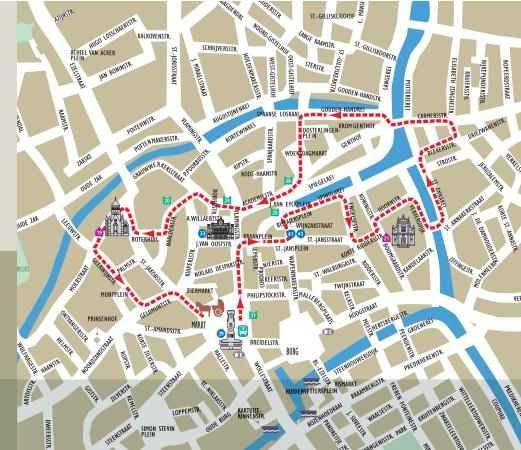
Wijnzakstraat 2

In the light museum you will get to know how we evolved from the torch and oil lamp to the incandescent bulb and LED. The complete history of interior lighting. In addition, here you can see the largest lamp collection in the world, good for more than 6,000 antiques.

» Walk via the Wijnzakstraat to the Biskajerplein. The square gets its name from the former Biskaje foreign merchant house

» Turn right into the Spinolarei and take a pause to admire its beauty.

THE NUMBER IN FRONT OF EACH PLACE OF INTEREST REFERS TO THE CITY MAP. THE ADDRESS IS GIVEN AFTER EACH PLACE OF INTEREST.



» Take the first street on the right. At number 16 of the Engelse straat was the English Weighhouse, which had two sets of scales. England was an important player in cloth weaving.

» Via the first street on the left, the Korte Riddersstraat, walk to the Sint-Maartensplein with its impressive Saint Walburgha's Church.

## 21 Saint Walburgha's Church

This splendid baroque church (1619-1642) was built by a Bruges Jesuit monk, Pieter Huyssens. The marble communion rail is remarkable, as is the high altar and the pulpit. In summer you can come here in the evening to be treated to tranquil music and atmospheric lighting. On the Sint-Maartensplein number 4 was the Schottish foreign merchant house.

» Turn the corner and walk via the Hoornstraat into the Verversdijk. The cloth dyers lived and worked in the Verversdijk. With its many weavers Flanders was the leader in cloth production. The material also had to be dyed and water was needed for that purpose. It is thus logical that the dyers sought the canals. The blue dyers mostly lived in this street. The new architecture of the College of Europe, which shows itself boldly between historic examples, is quite remarkable here. » Cross over the first bridge and take the first left to continue your trip along the dreamy Sint-Annarei.

» Continue via the Blekersstraat. This small street contains the oldest inn of Bruges, Café Vlissinghe.

» Via the Jeruzalemstraat you walk into the Carmersstraat. The Carmelite monastery was in the Carmersstraat. Foreign merchants found shelter there and could also worship there. Note the Carmelite under the bridge: it measures the level of the canals.

» Cross over the bridge, walk along the Langerei and then turn left straightaway into the Gouden Handrei. Unknown but certainly not unloved!

» Turn left before the Spaanse Loskaai. The Spanish merchants gathered here.





» Somewhat further you come to the Oosterlingenplein. The Oosterlingen (Orientals) were merchants from the East who, in contrast to their southern colleagues, formed themselves into a league: the German Hanse. Bruges played an important role as a Hanse office. The Oosterlingenhuis (15th century), where the German merchants met, is still largely preserved.

» On the Woensdagmarkt dominates the statue of Hans Memling. On the way to the Jan van Eyckplein, see one of the two authentic wooden Bruges facades from the 16th century that have withstood the ravages of time.

» Walk further on and you almost blindly come to the peaceful Jan van Eyckplein.



## **38** Old Tollhouse

🛃 Jan van Eyckplein 2 In this tollhouse (1477) tolls were levied on all goods that were unloaded in the Bruges inland port. Today it is a provincial information office. This square is also home to the statue of the famous Flemish painter, Jan van Eyck. Above the door of the small Pijndershuisje notice the two bearers who seem to be carrying the entire house.

> » Go to the top right-hand corner of the square and walk into the Academiestraat.

## 28 Burghers Lodge

Academiestraat 14 This 15th-century building was the meeting place for the prominent Bruges' citizens or burghers. It is now used as the National Archive. In a niche of the Burghers Lodge you will see a picture of the 'Bruges Bear', according to tradition, the oldest and most prominent resident of the city.

» At the end of the Academiestraat you come to the Vlamingstraat.


## 24 Ter Beurze House Vlamingstraat 35

In the square in front of this house, a former inn, traders conducted their business, from commercial transactions to exchange transactions. The name of the Ter Beurze House lies at the foundation of the Dutch word for exchange, 'beurs', which has also been adopted by various other languages.

## Lodge of Genoa, Venice and Florence

Close to Ter Beurze were three Italian foreign merchant houses: the Genoese Lodge, later dubbed the Saaihalle (Dull Hall), the Venetian Lodge (now a bookshop) and the Florentine Lodge (today a restaurant with the same name).

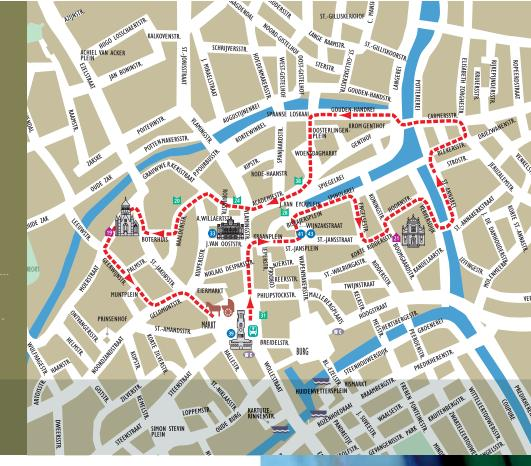
» At the Ter Beurze House take the Naaldenstraat. At number 30 was the Lucca foreign merchant house, mainly known for its silk imports.



## practical

## Hof Bladelin

VISIT TO THE INNER COURT > free BUILDING VISIT > € 1,00 OPEN > 9.00 a.m.-12.00 noon and 2.00 p.m. 5.00 p.m., every day except Sundays and public holidays.



## 20 Hof Bladelin

Naaldenstraat 19 In around 1440 Pieter Bladelin, treasurer of the Order of the Golden Fleece, commissioned the construction of the Hof Bladelin. In the 15th century, a subsidiary of the powerful Florentine Medicibank was housed here. Around the peaceful inner court you can still admire the stone medallion portraits of the former bank owners, Lorenzo de Medici and his wife.

(practical info see above)

» Turn into the small street on the left and cut across the enigmatic Boterhuis to end in the Sint-Jakobsstraat. Keep right here.

## 19 Saint Jacob's Church

Saint Jacob's Church was built around 1240 and somewhat later, in the 15th century, extended substantially thanks to donations from Burgundian dukes and many foreign merchants. It immediately explains the rich art heritage such as the tomb of Ferry De Gros († 1544), treasurer of the Golden Fleece. » Take the second street on the left and walk into the Moerstraat, and then after a few metres left again to come via the Geerwijnstraat to the Muntplein.

» In the attractive Muntplein, named after the mint ('munt' in Dutch) that was housed here in the 14th century, you can see the 'Flandria Nostra', an allegoric portrayal of the county of Flanders, according to some inspired by the horse-riding Maria of Burgundy. The contemporary corner building of Robbrecht and Daem is a horse of a completely different colour and shows remarkable similarities to the Concert Hall, built by the same duo of architects.

» You end in the Geldmuntstraat where you turn left to arrive back in the market square after a few steps.



26/27

ON FOOT, BY BOAT, HORSE-DRAWN CARRIAGE, MINIBUS



## On foot, by boat, horse-drawn car

## Discover Bruges on foot, by boat, horse-drawn carriage or minibus.

Admittedly you can also stroll, saunter or walk for a day or a weekend on your own, but sometimes you have to look at things from a different perspective. During a walk for example, a guide can show you many secret places, a boat trip on the mysterious canals is unforgettable, and a ride in a horse-drawn carriage is undoubtedly the height of romance. Or do you just want to see all the highlights of the city in a fast and comfortable way? Then get into a minibus of City Tour Brugge. On the way you will be given the necessary explanation in you own language.

## Bruges on foot

Not yet tired of walking and want to be guided expertly, then hurry to the tourist information point in the Concert Hall on 't Zand. Here you can register individually for a fascinating group walk that starts at 2.30 p.m. and takes two hours. In July and August they are organised every day, in June and September only at weekends.

OPEN > June & Sep: weekend Juli & Aug: every day PRICE > € 7.00

In winter (November to March) special evening walks start at the Concert Hall. MORE INFO > www.brugge.be/winter





## riage, minibus

## Bruges by boat

A visit to Bruges would not be complete without a trip on the Bruges canals. You can board at one of the five landing stages (see city map) for a half hour boat trip that will allow you to admire the best parts of the city from a completely different angle.

PRACTICAL > Mar-Oct: 10.00 a.m.-6.00 p.m. CLOSED > Nov-Feb (depending on weather conditions)

PRICE > Individual € 6.50
Children 4-11 years (accompanied by
an adult): € 3.00
Children under 4: free / Groups (min. 20 people):
€ 5.50

## Bruges by horse-drawn carriage

Nothing is quite so romantic as a horsedrawn carriage ride through the historic winding streets. You can get them at the market square (Markt) for a fairy-tale ride of half an hour and around halfway the horse and carriage take a brief stop at the tranquil Beguinage. A carriage can seat up to 5 people. During the trip the coachman will give you further explanations about what you are seeing.

PRACTICAL > 10.00 a.m.-10.00 p.m PRICE > € 34.00 per carriage



If you would like to be carried in comfort and style along Bruges' highlights, take the minibus of Sightseeing Line. Individual headphones provide commentary in your own language. The minibuses follow a set timetable and leave every hour from the market square (Markt). The trip takes 50 minutes.

#### PRACTICAL >

First bus: 10.00 a.m. Last bus: Jan-Feb: 4.00 p.m., Mar: 5.00 p.m., Apr-Jun: 7.00 p.m., Jul-Sep: 8.00 p.m., Oct: 6.00 p.m., Nov-Dec: 5.00 p.m.

PRICE > Adults: € 11.50
Children (6-11 years): € 6.00
Families (2 adults and 2 children): € 30.00

INFO > Sightseeing Line, Kanunnik Decoeneplein 6 | 8310 Bruges tel. 050/35 50 24 (10.00 a.m.-12.00 p.m. www.citytour.be









-----



## The most beautiful places of tran

## **Bruges by bicycle**

Cyclists are favoured in Bruges. As a cyclist not only can you easily ride from one historic monument to the next, you also have little to worry about when it comes to traffic. In Bruges, cyclists are more than properly catered for and you can cycle in both directions in around fifty one-way streets. A question of losing no time! Thus leave the beaten path and cycle in the quiet working class districts that lie hidden in the city centre. This route of tranquillity takes you to tall churches, monumental city gates, nostalgic windmills and many more picturesque places. Time to start pedalling!

Make it easy on yourself, join one of the guided cycle tours and ride in the tracks of an experienced guide (see page 35).

» Leave the market square (Markt) behind you and take the Vlamingstraat to discover the Hanse quarter.

» You pass the Royal City Theatre (Vlamingstraat 29), the Ter Beurze House (Vlamingstraat 35) and the houses of the Genoese, Venetian and Florentine foreign merchant housing companies..



33 Royal City Theatre Vlamingstraat 29



24 Ter Beurze House Vlamingstraat 35

> » Ride straight on up to the bridge where you will see the bay window of a goldsmith, and once past the bridge turn left straightaway into the Pottenmakersstraat. On the left you can see the remnants of the first defensive line around the city. Turn left, cross the bridge and round the corner, and ride straight into the Moerstraat. The church appears on your left.



## 19 Saint Jacob's Church

👗 Saint Jacob's Church was built around 1240 and somewhat later, in the 15th century, extended substantially thanks to donations from Burgundian dukes and many foreign merchants. It immediately explains the rich art heritage such as the tomb of Ferry De Gros († 1544), treasurer of the Golden Fleece.

THE NUMBER IN FRONT OF EACH PLACE OF INTEREST REFERS TO THE CITY MAP. THE ADDRESS IS GIVEN AFTER EACH PLACE OF INTEREST.



» Take the first street on the right, and you come to the Leeuwstraat where a splendid bridge spans the Reie.

» At the end turn left into the Oude Zak, and somewhat further is the Hof Sebrechts. This green oasis, located between the Oude Zak and the Beenhouwersstraat, was the convent vegetable garden of the Poor Clares of Saint Elizabeth in the 15th century.

» Go right at the end and ride along the Beenhouwersstraat to then cross over the ring of the Gulden-Vlieslaan. On the right you will see the 'Stil Ende', the remains of a canal partially filled in for the railway that has now completely disappeared.

» Turn left into the cycle path and continue riding along the water up to the Bloedput. Up until 1500 the surgeons of Bruges used this to dispose of the blood from the many daily bloodlettings with which they tried to cure their patients.

» Cross the road and follow the cycle path to the right, and then immediately turn left over the bridge and follow the gravel path alongside the water. Turn right at the end of that path.

## 14 De Bond

Buiten Smedenvest 1 Today the Bruges Cultural Centre displays recent work by leading plastic artists in Belgium and abroad. De Bond originally served as a cotton and wool weaving mill (1861). In 1890 the building became a sales hall of the Boerenbond (farmers union) and thus got its name 'De Bond'.

## **33** City gate Smedenpoort

The Smedenpoort was built in 1368 and later repeatedly rebuilt. A bell still hangs above the gate that announces the evening closing time. The bronze skull at the back of the gate is to remind people of a certain Francois vander Straeten, who in 1688 wanted to secretly open the gate to let in the French invaders. Only here is the double wall still visible. The old city gates formed part of

the medieval defensive line that was built around the city in the 13th-14th century.

Today you can happily cycle and walk along this delightful green line of the former defences.

## » Cross over the road and follow the gravel path.

## Water House

Along the city defence, on the other side, parallel to the H. Consciencelaan is the Water House. This 14thcentury building was an important link in the Bruges water network up until the mid 18th century.

## **City gate Boeveriepoort**

Although the Boeveriepoort was demolished in 1863, the name and foundations continue to exist. If you want to see them, you have to wait for the low water level in the interior canal. The name of the gate refers to the Latin term for 'fields' or 'where cows graze'.

» Take the cyclists tunnel under the Unesco roundabout, cross the junction and leave the station behind you.

*»* Follow the route along the Begijnenvest, the picturesque cycle path and footpath that is surrounded by trees and water.

#### 27 Gunpowder Tower

Just next to the bridge over the Minnewater is the Gunpowder Tower, a former munitions store.

## Minnewater (Lake of Love) and Minnewaterpark

This used to be a mooring place for the barges or canal boats that provided regular connections between Bruges and Ghent. Today it is a romantic place par excellence.



## 36 Barge Bridge

The very modern pedestrian bridge, Barge Bridge, connects the Bargeplein on the city side to the Minnewater Park. The Dutch designers designed a bright red asymmetric bridge that looks like a climbable reptile. Alongside this bridge, under the shelter, is a small building containing public toilets. For coach tourists, the Barge Bridge is the first promising introduction to the city.

» Follow the route along the Gentpoortvest.

## OS City gate Gentpoort

The old city gates formed part of he medieval defensive line that was built around the city in the 13th-14th century. Today you can happily cycle and walk along this delightful green line of the former defences.

» Continue riding along the Boninvest.

#### 01 Coupure

Unknown but certainly not unloved, the attractive inland port that stretches along the Coupure is without doubt one of the most beautiful places in Bruges. The new cycle bridge designed by the Swiss, Jürg Conzett, that bridges the Coupure, combines ingenious techniques with architectural purity and fits in perfectly with this special landscape.

» Continue cycling along the Kazernevest.

In the interior garden of the Court is the firing squad wall. During the First World War members of the resistance against the German occupation were executed here.

» A few metres further on you come to the city gate Kruispoort. Continue your ride along the Kruisvest

### **City gate Kruispoort**

Although this defensive bulwark (1402) forms part of the line that was built around the city in the 13th-14th century, it seems somewhat different to its colleagues. Indeed, the entire gate was built with white sand-lime brick. Its latest restoration dates from 2001.

### **Bonne Chiere**

This wooden post mill (1888) was taken from Olsene (East Flanders) to Bruges in 1911 and rebuilt. The mill is no longer operational.

» Climb the slope of this first mill and enjoy the privileged view of the garden of Saint George's Archers Guild.

Saint George's Archers Guild 35 Stijn Streuvelsstraat 59 Just like their colleagues from Saint Sebastian's Guild, the crossbowmen

of Saint George's keep their expensive archives and a unique collection of crossbows in their premises.

» Cycle alongside the water on the Kruisvest.

### 32 Bruggemuseum – Sint-Janshuis mill

This post mill (1770) provided faithful service until 1914. In 1964 it was reinstated and since then the sails have turned at full speed during summer when there is sufficient wind speed. The miller will be happy to explain things to you.

(practical info page 11)

» Now turn left into the Rolweg. First left you come to the Bruggemuseum – Gezelle.



## 22 Bruggemuseum – Gezelle Rolweg 64

The literary and biographical museum of Guido Gezelle (1830-1899), one of Flanders most well known poets, has been incorporated into the house where he was born. All kinds of documents and printed matter evoke the life and work of this poet priest. Modern literary presentations give the museum a contemporary vitality. The fine home with its romantic garden is located in a quiet working class district. (practical info page 11)

» Now take the first street on the left. You will ride past the tranquil Hugo Verrieststraat, and then further on past the Albrecht Rodenbachstraat you will come to the Stijn Streuvelsstraat and end at the Kantwerkersplein.



## 07 Jerusalem Chapel

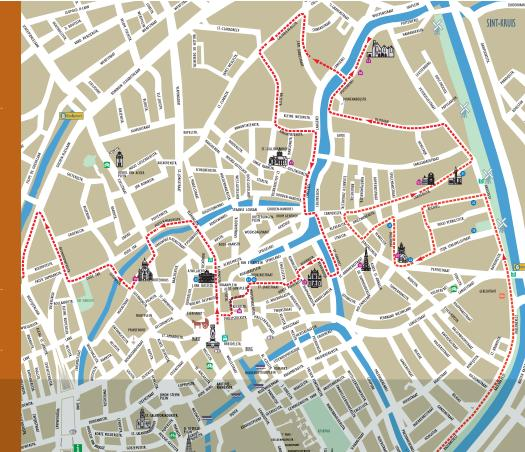
Peperstraat 3 The small quiet Jerusalem Chapel of the Adornes family was built in the 15th century in imitation of the Church of the Holy Sepulchre in

## practical

## Lace Centre

OPEN > **DEMONSTRATIONS >** afternoons PRICE > Individual € 2.50

PEPERSTRAAT 3A | CENTRE



Jerusalem. The remarkable 16thcentury interior has some unique stained glass windows and the tomb of Anselmus Adornes and his wife. (17th century)

## 24 Lace Centre

#### Peperstraat 3A

Just next to the church is the Lace Centre, housed in the 15th-century almshouses that were financed by the Adornes family. Lacework demonstrations are regularly given in the centre. In the shop you can buy the necessary material to have a go yourself.

(practical info see above)

» Keep right and turn into the Balstraat.

Lace School for the Young Balstraat 16



## 27 Bruggemuseum – Folklore Balstraat 43

The restored and poignant 17th century studios will take you back in time. You wander around a small classroom, a hattery, an old pharmacy, a confectionery, a glassworks and an authentic bedroom interior. Afterwards you can let all these impressions sink in in the pleasant

museum pub 'The Black Cat', or you can venture a quick game of petanque in the garden. (practical info page 9)

» Take the first street on the left and turn again into the Rolweg, then turn right three streets further on into the Jeruzalemstraat to end up at the Sint-Annaplein.



#### **16** Saint Anne's Church

The current church, inaugurated in 1624, replaced its gothic predecessor which was destroyed in 1582. In the lavish interior you can marvel at the marble rood loft, the choir stalls, the confessional boxes, the chandeliers and the baptismal font where Guido Gezelle was baptised.

> » Turn right into the Carmersstraat and follow it to the end.



## 03 English Monastery

Carmersstraat 85 The impressive dome of the monastery church (1736-1739) is one of the eye-catchers of the pleasant working class district of Saint Anne.

31 Saint Sebastian's **Archers Guild** Carmersstraat 174



The premises of this old venerable archers quild house valuable paintings, important archives and souvenirs of the membership of Belgian and British monarchs.

» Keep left to continue your route into the Peterseliestraat.

» Take the second street on the left. and you are on the Oliebaan.

» Ride up to the water and turn right, this is the Potterierei.



## 04 Episcopal Palace

Potterierei 72 This former Cistercian abbey of 'The Dunes' has an impressive 18th-century church.



## 13 Hospital Museum – **Our Lady of the Pottery** Potterierei 79

The history of Our Lady of the Pottery Hospital goes back to the 13th century when nuns and monks helped pilgrims, travellers and the sick. Over the years the hospital developed into a modern old people's home and the wards were converted into a museum. In that museum vou can see a rich collection of works of art. monastery and religious relics and many healthcare objects. The gothic church with baroque interior, formerly connected to the wards, is certainly worth a visit.

(practical info page 12)

» When leaving the chapel retrace your steps for a short while to ride over the next bridge. Cross over the bridge.

» Immediately turn left and follow the Langerei.

### Hof de Jonghe

You can get to this guiet, green secret place along the Langerei.

» Cross over the residential complex. Turn immediately right and ride into the J&M Sabbestraat.

» At the junction take the Calvariebergstraat, which is on your left.

#### Hof Sincfal

Behind the houses of the Calvariebergstraat is the Sincfal Park, which for centuries has had an indolent history. In 1262 the rich Clares set up their convent here, during the French

occupation the convent estate was auctioned off and the grounds served as a blanching field and vegetable garden. In 1867 the Capuchin Friars settled here, but in the Nineteen Sixties their numbers became so low that they had to sell their property. The new owner built a prestigious apartment complex, and 0.6 of a hectare of the monastery garden became a local park.

» Take the first street on the left and turn into the Baliestraat. Turn two streets further on, and cycle into the Annuntiatenstraat.

» Arriving at the Langerei turn right and continue along the waterside. Cross over the second bridge and ride along the other side via the Sint-Annarei.

In the small street on your left, the Blekersstraat, is the oldest inn in Bruges, Café Vlissinghe.

» However we do not turn into here, but continue our course.

» Two bridges further on you cross over again and immediately turn right, and through a short part of the Verversdijk you end up in the Hoornstraat, first street on the left. Ride to the end of the street. On the left you will see Saint Walburgha's Church.

## 21 Saint Walburgha's Church

This splendid baroque church (1619-1642) was built by a Bruges Jesuit monk, Pieter Huyssens. The marble communion rail is remarkable, as is the high altar and the pulpit. In summer you can come here in the

evening to be treated to tranguil music and atmospheric lighting.

» Keep left and cycle into the Korte Ridderstraat. Keep right and ride into the Sint-Jansstraat.

» On the corner of the Sint-Jansstraat and the Wijnzakstraat is the chocolate museum, Choco-Story and the light museum, Lumina Domestica.



Wijnzakstraat 2 (practical info page 13)

Lumina Domestica Wijnzakstraat 2 (practical info page 13)

» Continue riding up to the Sint-Jansplein.

» On the Sint-Jansplein take the Cordoeaniersstraat, the street in the top left corner.



## Saint Peter's Chapel

Keersstraat 1

This former count's chapel (11th century), later the chapel of the candle makers, is today shared by the United Protestant Church and the English Church.

» Follow the winding Cordoeaniersstraat and ride right into the Philipstockstraat.

» A few metres further on and your route ends back on the market square (Markt).

## YOU WANT TO SEE A LOT, BUT YOU DO NOT FEEL LIKE STOPPING AT EVERY CORNER AND DIGGING OUT YOUR MAP FROM YOUR RUCKSACK?

THEN JOIN ONE OF THE GUIDED CYCLE TOURS AND CYCLE IN THE TRACKS OF A LOCAL GUIDE. DISCOVER MINUTE ATTRACTIVE VILLAGES SUCH AS DAMME AND OOSTKERKE, CYCLE ALONG STRAIGHT CANALS, AND TRAVERSE PERHAPS THE MOST BEAUTIFUL FARMING COUNTRYSIDE IN EUROPE. IN BRIEF, AN IDYLLIC DAY OUT GUARANTEED TO END WITH A LOCAL BEER IN A TYPICAL FLEMISH CAFE.MORE INFO PAGE 35.



## 🚳 Bicycle rental points

#### Station

LOCATION > Station PRICE 1/2 DAY > € 6.50 (from 2.00 p.m.) PRICE DAY > € 9.50

EXTRA > only ordinary city bicycles CYCLE MAP > no free map - no sale DETAILS > collection point: 'Baggage' subject to submission of ID card and deposit (€ 12.50) CONTACT > Stationsplein, tel. 050/30 23 29

map: B13

### **De Ketting**

LOCATION> Gentpoortstraat 23 PRICE 1/2 DAY > € 5.00 PRICE DAY > € 5.00

EXTRA > Holland bikes and city bicycles CYCLE MAP > free city map (no cycle map) - no sale DETAILS > possibly a deposit

**CONTACT >** tel. 050/34 41 96

map: G11

#### **Eric Popelier**

LOCATION > Mariastraat 26 PRICE 1/2 DAY > € 7.00 PRICE DAY > € 10.00

EXTRA > also scooters and tandems CYCLE MAP > free city map (no cycle map) - no sale DETAILS > no deposit CONTACT > tel. 050/34 32 62

map: E10

#### Koffieboontje

LOCATION > Hallestraat 4 PRICE 1/2 DAY > € 7.00 PRICE DAY > € 10.00

EXTRA > mountain bikes, tandems, buggies, wheelchairs, scooters CYCLE MAP > free city map (no cycle map) - no sale DETAILS > credit card number or deposit of € 150.00 per bicycle CONTACT > tel. 050/33 80 27 info@hotel-koffieboontje.be www.adventure-bike-renting.be

## **Bauhaus Bike Rental**

**LOCATION >** Langestraat 145 **PRICE 1/2 DAY >** € 6.00 **PRICE DAY >** € 9.00

EXTRA > city bicycles and mountain bikes CYCLE MAP > free city and cycle map - no sale DETAILS > submission of credit card CONTACT > tel. 050/34 10 93 www.bauhaus.be/bikes.html

map: 17

## Snuffel Backpacker Hostel

**LOCATION >** Ezelstraat 47-49 **PRICE 1/2 DAY >** € 6.00 **PRICE DAY >** € 6.00

EXTRA > only city bicycles CYCLE MAP > free city and cycle map - no sale DETAILS > submission of driving licence or ID card CONTACT > tel. 050/33 31 33 www.snuffel.be map: D6

map: E9

YCLIN

## Made-to-measure cycling

## A day cycling around Bruges, what can you expect?

#### » Saint Trudo's Abbey Male junction number 68

The counts of Flanders used to live here, today it is the turn of the canoness sisters of the Holy Sepulchre. The abbey was skilfully restored in the 20th century and the 'Neerhof' houses the visitors centre, which is freely accessible at weekends. Notable points are the 'Hooghe Huus', an old pillory and the main tower from the 14th -15th century.

Pelderijnstraat 14 | Sint-Kruis http://users.skynet.be/abdijmale/ BUS > No. 6 Sint-Kruis/Malehoek, stop: Wollestraat (map: E9) DIRECTION > map: J8

## » Tillegembos Provincial Estate junction number 70

This splendid estate of a good 117 hectares has a finely restored 14th-century water stronghold, many footpaths, a horse mill, sun terraces and playing fields. You will see that you can easily amuse yourself here for hours.

Tillegemstraat 81 | Sint-Michiels BUS > No. 25, Sint-Michiels/Driehoek, stop: Biekorf (map: E8) and Station (map: B13) DIRECTION > map: A10

### » Tudor City Estate junction number 71

Around this stately Tudor castle is an immense park of a good 40 hectares, open free of charge every day from sunrise to sunset. From May to October you can also visit the herb garden and the bee garden (Monday-Friday 2.00 p.m. - 5.00 p.m., Sundays and public holidays 2.00 p.m.-6.00 p.m.)

Municipal Parks & Public Gardens Department, Zeeweg 147, Sint-Andries | tel. 050/32 90 11 OPEN > Mon-Fri: 8.30 a.m.-12.00 noon & 2.00 p.m.-4.00 p.m. BUS > No. 5 Sint-Andries/Hermitage, Biekorf (map: E8) DIRECTION > map: A10

## » Beieren Fort Provincial Estate junction number 10

An earthen fortress from 1704, the ruins of a castle and an impressive landscape, that's Beieren Fort in a nutshell. Overgrown moats, open lakes, curved poplars, romantic bridges and the old castle garden invite you to saunter for hours. The Fort is conveniently close to the canal between Bruges and Damme!

Gemene Weidestraat 51 | Koolkerke BUS > No. 4 Koolkerke, stop: 't Zand and Station (map: C10 and B13) DIRECTION > map: 12

## » Beisbroek City Estate junction number 71

Stroll in this immense castle park, find your way along the educational nature path, or discover a new planet in the public observatory. In Beisbroek, adventures are open to the young and old, the big and small.

For further info: page 43

## » Sint Andries' Abbey Zevenkerken junction number 72

This Benedictine abbey, founded around 1100 and rebuilt after being destroyed by the French, lies in extensive woodland. Here you can visit the sedate abbey church, enjoy a best beer in the Benedictine yard or lose yourself in one of the religious-liturgical works sold in the adjacent bookshop.

Torhoutsesteenweg | Loppem

## www.zevenkerken.org

**BUS >** No. 72, Brugge/Loppem/Zedelgem, stop Heidelberg

Info: Lijnwinkel, Stationsplein: tel. 070/22 02 00 stop: 't Zand and Station (map: C10 and B13) DIRECTION > map: A10



## Made-to-measure cycling

IN THE WET- AND WOODLANDS SURROUNDING BRUGES YOU CAN CYCLE FROM ONE NATURAL LANDSCAPE TO THE NEXT PICTURESQUE VILLAGE

THE 1,000 KILOMETRE CYCLE NETWORK IS CONVENIENT, A SUCCESSION OF ATTRACTIVE AND SAFE CYCLE PATHS FROM WHICH YOU CAN CHOOSE YOUR OWN PERSONAL ROUTE, JUNC-TION BY JUNCTION. FROM THE MOATS OF BRUGES YOU CAN SEAMLESSLY JOIN THIS CYCLE NETWORK IN THE WINK OF AN EYE IN ORDER TO ROAM THIS SPECIAL REGION OF GLORIOUS CASTLES, CHARMING POLDER VILLAGES AND ROLLING MEADOWS. IDEAL FOR ANYBODY WHO WANTS TO TURN HIS BACK ON THE CITY FOR A DAY.

> PRICE: 1 CYCLE NETWORK MAP: € 6.00, FOR THE NORTHERN AND SOUTHERN MAP TOGETHER € 11.00. AVAILABLE FROM THE INFORMATION OFFICES IN THE CONCERT HALL AND IN THE STATION. INFO: WWW.BRUGSEOMMELAND.BE

## Cycling trips with guide

» QuasiMundo Biketours Brugge

MARCH-OCTOBER 'BRUGES BY BICYCLE' > from 10.00 a.m. to 12.30 p.m. 'WET- AND WOODLANDS BY BICYCLE'' > from 1.00 p.m. to 5.00 p.m.

MEETING POINT > Burg LANGUAGE > English RESERVATIONS > advisable GROUP ARRANGEMENTS > Tailor-made

are possible

PRICE > Adults € 24,00 Students (under 26) € 22.00 Children (under 8) free

bring your own bicycle and pay just € 15.00 (including guide, drink in the local bar, raincoat, water)

LIKE TO KNOW MORE? > tel. 050/33 07 75 www.quasimundo.eu » The Pink Bear Bike Tours

'DAMME AND THE POLDERS' THROUGHOUT THE YEAR > from 10.25 a.m. to 2.00 p.m.

-----

MEETING POINT > Belfry (Belfort) LANGUAGE > English

RESERVATIONS > advisable GROUP ARRANGEMENTS > are possible

-----

PRICE > Adults € 20.00 Students (under 26) € 18.00 Children (under 8) free

bring your own bicycle and pay just € 14.00

LIKE TO KNOW MORE? > Tel. 050/61 66 86, mobile phone 0476/74 45 25, www.pinkbear.freeservers.com

#### » The Green Bike Tour

**APRIL-OCTOBER >** from 10.00 a.m. to early afternoon

MEETING POINT > in front of the station LANGUAGE > Dutch, French or English RESERVATIONS > advisable

**PRICE >** € 13.65

Bring your own bicycle and if you are more than 10 people then pay just € 7.45





## Out in Bruges

## These cultural venues guarantee a fine evening out for you.

### » Concert Hall

A controversial look, an intimate Chamber Music Hall (320 seats) and impressive Auditorium (1,295 seats). Old and new, yesterday, today and tomorrow assemble here.

't Zand 34 www.concertgebouw.be

#### » City Theatre

One of Europe's best preserved city theatres (1869) with palace foyer and majestic theatre hall. A platform for top international productions of contemporary dance, theatre and concerts.

#### Vlamingstraat 29

www.cultuurcentrumbrugge.be

#### » MaZ

The den of youth culture and the address for young theatre and dance energy and many concerts. From big names to intimate club talent.

Magdalenastraat 27 www.cultuurcentrumbrugge.be

## » De Werf

Famous name in the jazz world and an important concert organiser for Belgian and foreign musicians. Also the place for a good play, from contemporary productions to kids theatre.

Werfstraat 108 www.dewerf.be





#### Festivals and Exhibitions

The monthly entertainment magazine events@brugge, available free of charge from the information offices in the Concert Hall and in the station, contains a detailed calendar of events.

#### » Ascension Day, 1 May 2008

**Procession of the Holy Blood:** For many years tableaux from the Old and New Testament have been strikingly portrayed during this popular city procession.

www.brugge.be

#### » 4, 5 & 6 July 2008

**Cactus Festival:** Attractive open-air music festival with rock, reggae, dance and world music in the Minnewater Park.

#### www.cactusmusic.be

#### » 1 to 9 August 2008 inclusive

Festival of Flanders - Musica Antiqua: This festival for old music not only presents original concerts but also organises international competitions and exhibitions, talks, master classes and surprising kids and youth workshops.

www.festival.be/brugge

#### » 25 July to 9 August 2008 inclusive

**Klinkers:** Contemporary, varied music festival that wins over the entire Bruges city centre.

www.klinkers-brugge.be

### The Face of Lace <u> » 14 November 2008 to 1 Mar</u>ch 2009 inclusive

Artists and designers are under the spell of lace. From elegant lampshades and transparent furniture to gates of wound metal, these days lace can be enjoyed in many forms. From November 2008 to March 2009 the whole of Bruges will be swathed in lace, a bold mix of tradition and innovation in various indoor and outdoor locations. The city then becomes a great exhibition area where contemporary design objects and monumental installations interact with the old buildings, canals and streets.

#### » 15, 16, 18, 20, 22 & 23 August 2008

**Canal Festival:** Enchantingly lit scenes presented on and along the Bruges canals, a magical evening spectacle in the city centre.

#### www.comitevoorinitiatief.be



#### info & tickets >

In&Uit in the Concert Hall on 't Zand Every day from 10.00 a.m. to 6.00 p.m. & on Thursday until 8.00 p.m.

TiNCK: Tel. 070/22 50 05 / www.tinck.be Mon-Fri: 9.00 a.m. to 7.00 p.m. / Sat: 9.00 a.m. to 12.30 p.m. Sun & public holidays: closed

## Worth the trip!

#### Lissewege

With its charming canal, white polder houses and extensive meadows, Lissewege has been nominated as one of the prettiest villages (among many) in Flanders. It is the classic example of how a Flemish village should look. Lively, charming, a touch nostalgic and well stocked with good places to eat. You can also easily discover this delightful polder village by bicycle. Lissewege is a compulsory stop on the bicycle network (see page 35). Welcome to Lissewege where time will always almost stand still.

The free magazine 'Zeebrugge, Lissewege aan zee' can be obtained from the tourist information offices in the Concert Hall and in the railway station. **LIKE TO KNOW MORE? >** VWV Lissewege Oude Pastoriestraat 5 | 8380 Lissewege 050/55 29 55 | www.lissewege.be

#### » Welcome Church of Our Lady

It is no accident that this impressive 13thcentury brick complex is a cathedral of a church. Lissewege was after all a compulsory stop for all those travelling on foot to Santiago de Compostela. The attraction is undoubtedly the church tower that provides a unique and unforgettable panoramic view of the polders.

OPEN TOWER > May-Oct: on request, Jul & Aug: 3.00 p.m.-5.00 p.m. OPEN CHURCH > every day: 10.00 a.m.-5.00 p.m. Tel. tower keeper: 0495/38 70 95 (after 2.30 p.m.)

#### » Visitors Centre

The Visitors Centre combines the rich past of the white village, with more than 1,000 years of history, and the former Cistercian abbey, Ter Doest. Unique photos, maps, models and a collection of archaeological finds introduce you to Lissewege in an appropriate way. The friendly reception staff will answer all your questions.

**OPEN > Jul-Sep:** 2.00 p.m.-5.30 p.m. **PRICE >** € 1.50 for the "Saints and their Lives" exhibition

Oude Pastoriestraat 5 | 8380 Lissewege

#### » Ter Doest

Today you can still admire the imposing gothic barn (14th century) of this former Cistercian abbey (12th century). The barn was recently gloriously restored. The pigeon tower (1651) and the monumental gatehouse (1662) have kept a spirited stand over the years.

OPEN ABBEY BARN> 10.00 a.m.-5.00 p.m.





#### Zeebrugge

You already know that Zeebrugge is a world port of stature, but this remote corner of Bruges is much more. It has an extensive beach for example, good for a nonchalant holiday atmosphere, and genuine fishing districts with unadulterated fishermen's cafes and a fashionable marina. In short, the entire world comes together in Zeebrugge. In addition, in Zeebrugge you can join the coastal cycling route that connects all Belgian bathing towns to one another, or take the cycling network of the Bruges' wet- and woodlands. Thus, time is short.

#### » Port cruise

If you want to watch the port activities from the water, you can take a trip on the River Palace, a boat operated by Euro-Line. You will sail along the naval base and the Pierre Vandamme lock (one of the largest locks in the world), go past the LNG terminal, the wind farm, and watch the immense container boats sail in and out. In brief, a feast for the eyes.

#### PRACTICAL >

**Groups**: subject to reservation from early March to November 2008

Individuals: departures: 2.00 p.m. and 4.00 p.m.

During the Easter holidays: Thu, Fri, Sat and Sun and Easter Monday

**On Sundays and public holidays:** in May, June and September

Daily: July & August Extra departure at 11.00 a.m. in August DEPARTURE > The old fish market

PRICE > Individual: Adults:  $\in$  8.70 Children aged 3-12:  $\in$  6.50 Senior citizens:  $\in$  8.10 Groups (as of 20 people) Adults:  $\in$  8.10 Children aged 3-12:  $\in$  6.10 During the season there is also a dinner-dance on board the River Palace on Saturday evenings. For dates: tel. 0475/20 94 52 River Palace berth: Oude Vissershaven, Zeebrugge (old fish market Zeebrugge)

LIKE TO KNOW MORE? > Euro-Line Charles de Kerckhovelaan 151 | 9000 Gent Tel. 0475/20 94 52 | Fax 09/224 22 96 info@euro-line.be | info@havenrondvaarten.be www.euro-line.be

#### » The beach

In winter this is the place to get a breath of fresh air. In summer, you can come to this wide, safe sandy strip to sunbathe, swim and lounge around in the company of many people from Bruges. Did you know that in summer you can get to the beach by rail?

#### » Seafront

In this maritime theme park, aptly located in the old fish market, you will duck under to see what is going on below sea level. Afterwards, it is time to learn something about the history of Zeebrugge port, and the fishermen will take you into their hard sea life. Then set course for the Russian submarine, Foxtrot, and the lightship, West-Hinder. Guaranteed to be an experience with a lasting impression. Your kids can enjoy themselves in the new pirates' paradise.

**OPEN >** Everyday from 10.00 a.m.-6.00 p.m. July and August from 10.00 a.m.-7.00 p.m. **CLOSED >** from 7 to 25 January 2008

#### PRICE >

#### Individual:

Children up to 1m (accompanied by parent): FREE Children up to 12:  $\in$  8.50 Adults:  $\in$  10.50 Over 65:  $\in$  10.00 **Groups (as of 20 people)** Children up to 12:  $\in$  6.25 Adults:  $\in$  8.50

LIKE TO KNOW MORE? > Seafront,

Vismijnstraat 7-9 | 8380 Zeebrugge 050/55 14 15 | www.seafront.be



#### Damme

Another absolute must is the picturesque Damme. This medieval town stretches along the canal between Bruges and Damme and provides a beautiful setting in the centre between Bruges and the North Sea coast. In its ambling streets you will find many bookshops alongside good restaurants. From comic book shops to antique shops, Damme is thus Flanders' very first book village.

LIKE TO KNOW MORE? > Toerisme Damme, Huyse de Grote Sterre Jacob van Maerlantstraat 3 | 8340 Damme 050/28 86 10 | www.toerismedamme.be

#### » Lamme Goedzak

If you prefer not to work up a sweat, then take a return trip on the Lamme Goedzak, the nostalgic river boat that will take you to Damme. Board at the Noorweegse Kaai. A bus will take you from the station or market square [Markt] to the jetty and back again.

**PRACTICAL >** Daily: from 1/4 to 3/10

Departure Bruges: 10.00 a.m.-12.00 noon-2.00 p.m.-4.00 p.m.-6.00 p.m. Departure Damme: 9.15 a.m.-11.00 a.m.-1.00

p.m.-3.00 p.m.-5.20 p.m.

#### PRICE SINGLE >

Individual: Adults: € 5.50 Over 65: € 5.00 Children (aged 3-11): € 4.00 Groups (min. 30 people): Adults: € 5.00 Over 65: € 4.50 Children (aged 3-11): € 3.80

#### PRICE RETURN >

Individual: Adults: € 7.00
Over 65: € 6.00
Children (aged 3-11): € 5.00
Groups (min. 30 people):
Adults: € 6.50

#### Over 65: € 5.50 Children (aged 3-11): € 4.50

BUS > (BUSES ALSO DURING SCHOOL HOLIDAYS) No. 4 Sint-Jozef-Koolkerke, stop: Markt. Special bus from 1/4 to 1/10, No. 43 'Brugge-Damme' to jetty:

From the station: 9.33 a.m.-11.33 a.m.-1.33 p.m.-2.33 p.m.-3.33 p.m.-5.33 p.m.

From the Markt: 9.39 a.m.-11.39 a.m.-1.39 p.m.-2.39 p.m.-3.39 p.m.-5.39 p.m.

INFO | RESERVATION > Toerisme Damme Tel. 050/28 86 10 | toerisme@damme.be

To make things even easier, you can take one of the City Tour minibuses. You will then be taken to Damme and after sailing back with the Lamme Goedzak you will be picked up at the quay and taken back to the market square. This excursion operates from April to September inclusive, lasts two hours and costs  $\in$  16.50. Children (aged 6 to 11) pay  $\in$  8.25. Meet at the market square (Markt) at 4.00 p.m. **Like to know more?** Sightseeing Line Brugge | Kanunnik Decoeneplein 6 | 8310 Brugge 050/35 50 24 (10.00-12.00 noon) | www.citytour.be



#### » On your bike

If you want to fully experience 'the flat country', you only have to get on your bike and pedal your way to Damme. This medieval town is only a few kilometres further on and the car-free cycle route along the canal between Bruges and Damme guarantees continual sights of postcard beauty. From herons landing gracefully on the water, to anglers who finally get a bite. Swaying trees provide the soundtrack. 'Forts and Dykes between Bruges and Damme': theme cycling trip from Bruges, available from In&Uit in the Concert Hall on 't Zand.





#### INTASIA -----------\*\*\*\*\*\*\*\*\* ADDRESS AND ADDRESS ADDR TERRETE CREATERING AVERAGENES CONTRACT DESCRIPTION OF CONTRACTOR THE PERSON ADDRESS OF TAXABLE PERSON ADDRESS 1111111 SHITLE T TTTTTT THE PROPERTY AND DESCRIPTION OF TAXABLE PROPERTY. TRATING IN CO. \*\*\*\*\* AND DESCRIPTION ADDRESS OF ADDRES anna TRUE IN CO. THE OWNER ADDRESS OF A DESCRIPTION OF A TRADUCTOR STREET, STREET, ST. AND DESCRIPTION OF THE OWNER OWNE TRADUCT ADDRESS OF TAXABLE mmm \*\*\*\*\*\*\* \*\*\*\*\*\*\*\*\* 107

#### » Triple Treat Quasimodo chocolate, waffles and beer

This relaxing, English-speaking minibus trip takes you to prestigious castles, the medieval Damme, and you can enjoy splendid waffles, finger-licking chocolates and Belgian regional beers.

From February to December on Mondays, Wednesdays and Fridays, you are picked up at 9.15 a.m. from the Parkhotel on 't Zand (map C9) and returned at 5.00 p.m. On request you can be collected at your hotel.

PRICE > € 55.00, under 26 € 45.00, including packed lunch, entrance fees and tickets.

LIKE TO KNOW MORE? > Quasimodo Tours Tel. 050/37 04 70 | Fax 050/37 49 60 freephone 0800/97525, info@quasimodo.be | www.quasimodo.be

#### **Battlefields**

Around 50 kilometres from Bruges is Westhoek, the green border region that stretches between the North Sea coast and France. This is the rolling setting of the Great War, and today the traces of the First World War determine the landscape. An area that you have to see. You will never forget it afterwards.

#### » WWI Battlefields Tour

Quasimodo takes you on a personal and relaxing minibus trip along Passendale, Hill 60, various trenches and bunkers, various cemeteries, the Menin Gate, different monuments (ANZAC, Canadian, British and Irish), in brief all highlights. From February to the new year on Sundays, Tuesdays and Thursdays. From April to October inclusive also on Wednesdays, Fridays and Saturdays. You will be collected at 9.15 a.m. at the Parkhotel on 't Zand (map C9), and on request you can also be collected at your hotel, and returned around 5.00 p.m.

The English-speaking excursion costs € 55.00, and for those under 26 € 45.00 (including packed lunch and tickets).

LIKE TO KNOW MORE? > Quasimodo Tours, Tel. 050/37 04 70 | freephone 0800/97525 www.quasimodo.be

» Flanders Fields Battlefield Daytours

\*\*\*\*\*

\*\*\*\*\*\*\*\*

Small groups (maximum 8 people) and individual passengers are collected at their hotel for a minibus tour to the sights of Westhoek.

#### > Flanders Inside out

\*\*\*\*\*\*

This tour takes you past a German cemetery in Langemark, the Tyne Cot Cemetery in Passendale, the Menin Gate, the Pool of Peace at the Kemmelberg, the Talbot House in Poperinge, and the Trench of Death in Diksmuide. Departure each morning at 8.45 a.m. from Wednesday to Sunday inclusive, returning at 5.30 p.m. Tickets cost € 59.00, and if you have a student card you pay € 50.00. On request, Canadian, Australian, Irish and American monuments can also be visited

#### > Last Post Daytours

This short evening trip takes you to Ypres and back to see the last post ceremony at the Menin Gate.

**DEPARTURE >** 6.15 p.m. (return around 9.15 p.m.) **PRICE >** € 40,00

LIKE TO KNOW MORE > Daytours freephone 0800/99 133, tel. 050/34 60 60 www.visitbruges.org

# TAILOR-MADE FO

## Tailor-made for kids

#### Boudewijn Seapark Brugge

A fine wild amusement park for young and old with many attractions, from a pirates' ship and Ferris wheel to the rollercoaster. In Europe's most modern covered Dolphinarium playful dolphins steal the show while the sea lions provide the spectacle in the brand new open-air theatre. The panoramic aquariums give you a view below water level.

PERFORMANCES > Daily performances with dolphins, sea lions, birds of prey, seals (2 to 4 shows per day). For the timetable of all performances, up to 4 per day, consult www.boudewijnseapark.be

**INFO & TICKETS >** In&Uit in the Concert Hall on 't Zand

**OPEN > July and August :** every day from 10.00 a.m. to 6.00 p.m.

Easter holiday: 10.00 a.m.-5.00 p.m.

May, June: daily, except Wednesdays: 10.00 a.m.-5.00 p.m.

September: every Wednesday, Saturday and Sunday: 10.00 a.m.-5.00 p.m.

INFO > Boudewijn Seapark Brugge A. De Baeckestraat 12 | 8200 Sint-Michiels Tel. 050/408 408 | fax 050/38 23 43 info@boudewijnseapark.be | www.boudewijnseapark.be

Accessible just outside the city centre.

BUS > No. 7 & 17 Sint-Michiels, stop 't Zand (map: C10) & Biekorf, Kuipersstr. (map: E8)



Are your kids more than tired of the traditional city walk, then we have good news for you. Recently a brand new kids walk has been developed that will keep your kids interested with adventurous search assignments, amusing anecdotes and nice facts throughout the walk. Put an end to the moans, walking has never been so exciting!

The map for the walk also includes many child-friendly tips and also provides detailed information on museums, cinemas and amusement parks.

**PRICE** > "Bruges – kids welcome": € 2.00, available in Dutch, French and English from In&Uit in the Concert Hall on 't Zand.



#### Indoor playgrounds

Birthday parties, school trips or just a pleasant afternoon, these indoor playgrounds guarantee hours of fun. While the smallest can safely live it up without hindrance, the parents can keep a reassuring eye on them from the cafeteria. The solution for all those who want to get through a rainy afternoon without a lot of drama.

#### » De Toverplaneet

**OPEN >** Wed: 1.00 p.m.-8.00 p.m., Fri: 3.30 p.m.-8.00 p.m.

Sat, Sun and holidays: 10.30 a.m.-8.00 p.m. (May be closed on hot summer days) PRICE > € 6.00 (Accompanying adults: free)

Legeweg 88 | 8200 Sint-Andries Mobile phone 0478/22 69 29 www.detoverplaneet.be

BUS > No. 9, Stop: Rozenhof (map: A10)

#### » Speeldorp

**OPEN >** Wed, Sat, Sun and school holidays: 1.00 p.m. - 7.00 p.m.

**PRICE >**  $\in$  5.00 (Accompanying adults: free)

Diksmuidestraat 5 | 8000 Brugge

tel. 050/34 84 27 | Mobile phone 0496/81 65 63 | fax 050/34 84 28 | www.speeldorp.be

**BUS >** No. 14, Stop: Krakelebrug or De Veste (map: E3)



 $\odot$ 



## Kids farm

**The Seven Turrets** 

This 14th-century loans court harbours a cheerful kids farm with many activities. But you can also just drop in and enjoy a cup of coffee on the terrace while your kids knock about in the playground. The finely restored pigeon tower and the gothic barn are nice extras. You can order the annual programme free of charge.

**OPEN >** Freely accessible on weekdays and weekends from 8.00 a.m. to sundown

INFO > Kids farm: tel. 050/35 40 43 Municipal Parks & Public Gardens Department | tel. 050/32 90 11 (Mon-Fri: 8.30 a.m.-12.00 noon |

2.00 p.m.-4.00 p.m.)

CAFETERIA > tel. 050/37 13 04

**open:** daily from 2.00 p.m. (Sundays as of 11.00 a.m.)

**closed:** Mondays and Tuesdays (during school holidays closed on Tuesdays only)

Canadaring 41 | 8310 Assebroek

BUS > No. 2 A.Z. Sint-Lucas/Assebroek, Stop: Biekorf (map: E8) Direction > via Generaal Lemanlaan (map: I12)

 $\odot$ 

#### Beisbroek City Estate

In this immense castle park with an area of 98 hectares, it is delightful to stroll in the woods and the heathland. Or would you prefer an educational path through nature? In the nature centre, an interactive exhibition and a field lab give you an appropriate answer to your questions on nature. If you just want a quiet time, hurry along to the deer field or one of the picnic zones.

#### OPEN >

Apr.-Nov: Mon-Fri: 2.00 p.m.-5.00 p.m. | Sun: 2.00 p.m.-6.00 p.m. March: Sun: 2.00 p.m.-6.00 p.m.

**Haren:** San: 2.00 p.m. 0.00 p.m.

Municipal Parks & Public Gardens Department | tel. 050/32 90 11

(Mon-Fri: 8.30 a.m.-12.00 noon | 2.00 p.m.-4.00 p.m.)

#### » The Public Observatory

In the Public Observatory you can watch the sun, the stars and the planets. The modern Scythe Planetarium, the interactive exhibition and the well equipped observatory reveal fascinating secrets of the night sky to you.

**New!** Planet path: a fascinating footpath that leads to the castle....

OPEN PLANETARIUM PRESENTATIONS > Wed: 3.00 p.m. and 4.30 p.m. | Fri: 8.30 p.m. Sun: 3.00 p.m. and 4.30 p.m. Group visits (min. 15 people)



possible by appointment Extra presentations during school holidays

PRICE FOR PLANETARIUM PRESENTATIONS > Children: € 4.00

Adults: € 5.00

INFO > Zeeweg 96 | Sint-Andries | tel. 050/39 05 66 info@beisbroek.be | www.beisbroek.be

BUS > No. 52 Brugge/Gistel/Oostende, No. 53 Brugge/Jabbeke Stop: 't Zand and Station (map: C10 and B13) DIRECTION > via Torhoutse Steenweg

(map: A10)



## PRACTICA



## Practical

#### **Cash machines**

DE POST > Markt 5 | map: E8 KBC > Steenstraat 38 | map: D9 FORTIS BANK > Simon Stevinplein 3 | map: D9 EUROPABANK > Vlamingstraat 13 | map: E8 AXA > 't Zand 1 | map: C9 STATION > Stationsplein | map: B13

#### Cinemas

» Programmes from In&Uit in the Concert Hall on 't Zand
 » All films are shown in their original language
 » See also www.cinebel.be

LUMIÈRE > Sint-Jakobsstraat 36 www.lumiere.be | map: D7 KINEPOLIS BRUGGE > Koning Albert-I-Laan 200 www.kinepolis.com/brugge | map: A14

#### **Church services**

- » BEGUINAGE CHURCH > Sun: 9.30 a.m.
- » BASILICA OF THE HOLY BLOOD > Sun: 11.00 a.m.
- » HOLY MAGDALENA > Sun: 10.00 a.m.
- » OUR LADY > Sat: 17.30u, Sun: 11.00 a.m.
- » CAPUCHINS> Sat: 6.00 p.m., Sun: 7.00 a.m. & 10.00 a.m.
- » SAINT ANNE'S > Sun: 10.30 a.m.
- » SAINT GILE'S > Sun: 10.00 a.m.
- » SAINT JACOB'S > Sat: 4.30 p.m.
- » SAINT SAVIOUR'S > Sat: 4.00 p.m., Sun: 10.30 a.m.
- » SAINT WALBURGHA'S > Sun: 7.00 p.m.
- » ENGLISH CHURCH / Saint Peter's Chapel, Keersstraat 1 > Sun: 6.00 p.m.
- » UNITED PROTESTANT CHURCH / Saint Peter's Chapel, Keersstraat 1 > Sun: 10.00 a.m.
- » FREE EVANGELICAL CHURCH / Naaldenstraat 18 > Sun: 10.00 a.m.

#### Internet

#### » THE COFFEE LINK

- **OPEN >** 11.00 a.m.-6.00 p.m.
- CLOSED > Thursdays & Fridays
- PRICE > 10 minutes € 2.00 | 25 minutes € 5.00 ADDRESS > Congress Hall Oud-Sint-Jan
- Mariastraat 38

INFO > tel. 050/34 99 73 | info@thecoffeelink.com map: D10

#### » TELEBOUTIQUE

OPEN > Mon-Sat: 10.00 a.m.-10.00 p.m. | Sun: 10.30 a.m.-10.00 p.m. CLOSED > Friday afternoon between 2.00 p.m.-3.30 p.m. PRICE > € 2.00 per hour ADDRESS > Corner of Langestraat-Predikherenstraat, 8000 Bruges INFO > tel. 050/61 67 39 map: 68

#### .....

#### » SNUFFEL BACKPACKER HOSTEL

- PRICE > € 1.00 per half hour ADDRESS > Ezelstraat 47-49, 8000 Bruges INFO > tel. 050/33 31 33 info@snuffel.be | www.snuffel.be
- map: D6

#### » BAUHAUS

PRICE > first 15 minutes € 1.00 + € 0.05 per minute

ADDRESS > Langestraat 145, 8000 Bruges INFO > www.bauhaus.be

map: I7

#### Shopping & market days

#### MARKET DAYS

- » WEDNESDAYS > 8.00 a.m.-1.00 p.m. | Markt | Food & flowers
- » SATURDAYS > 8.00 a.m.-1.00 p.m. | 't Zand & Beursplein | Miscellaneous
- » SUNDAYS > 8.00 a.m.-1.00 p.m. | Ten Briele, Gemeenteafdeling Sint-Michiels | Miscellaneous
- > TUESDAY TO SATURDAY INCLUSIVE > 8.00 a.m.-1.00 p.m. | Vismarkt | Fish
- » SATURDAYS, SUNDAYS AND PUBLIC HOLIDAYS > from 15 March to 15 November | 10.00 a.m.-6.00 p.m. | Dijver | Antiques and second-hand

#### Medical help

- » DUTY DOCTORS
- 8.00 p.m. to 8.00 a.m. | tel. 078/15 15 90 **DUTY PHARMACIES**
- 9.00 a.m. to 10.00 p.m. > tel. 050/40 61 62 or 0900/10 500
- 10.00 p.m. to 9.00 a.m. > tel. 101
- » S.O.S. EMERGENCIES > tel. 100
- » HOSPITALS A.Z. St.-Jan > tel. 050/45 21 11 St.-Lucas > tel. 050/36 91 11 St.-Franciscus Xaveriuskliniek > tel. 050/47 04 70 Red Cross > tel. 050/32 07 27
- Flemish Cross > tel. 050/33 26 28
- » ANTI-POISON CENTRE > tel. 070/245 245

#### Bureaus de change

GOFFIN CHANGE > Steenstraat 2 | map: E8 PILLEN R.W.J > Rozenhoedkaai 2 | map: F9



#### Parking

Bruges is a city made for people. Most sights are within walking distance from where you are staying. In order to keep the historic city centre attractive and accessible, the above-ground parking in the city centre is limited in time (max. 4 hours in the blue zone and 2 hours in the pay-parking zone). You can safely leave your car in one of the underground car parks (max. € 8.70/24h). Your hotel can give you more information on the parking facilities in the vicinity of your hotel. The cheapest and biggest car park is at the station. You pay € 2.50 per day, including bus transfer with De Lijn to the city centre. You do not need to wait long, a free bus to the centre leaves very regularly.

#### » CENTRUM 'T ZAND

CAPACITY > 1400 OPEN > Sun-Thu: 07.00 a.m.-01.00 a.m., Fri-Sat: 24/24 PRICE > Evening rate: € 2.50 after 7.00 p.m. (max.

duration 12 hours)

1 hour: € 1.20 | 2 hours: € 2.40 | 3 hours: € 3.50 4 hours: € 4.30 | 5 hours: € 5.00 | 6 hours: € 5.70 then € 0.50 per hour to a maximum daily price of € 8.70

#### » CENTRUM STATION CAPACITY > 1500 OPEN >Sun-Thu: 24/24, Fri-Sat: 24/24 PRICE > € 0.50 per hour (max. for 24 hours € 2.50)

During your stay, you can use the Stadslijn 12 Centrum that continually shuttles between the most important city stops such as the Markt (map E8), the Biekorf (map E8), the station and the Katelijne car park. From Monday to Friday from 7.38 a.m. to 6.59 p.m., on Saturday from 7.31 a.m. to 6.28 p.m., on Sundays and public holidays from 9.11 a.m. to 6.59 p.m. A prepurchased ticket costs € 1.20, on the bus you pay € 1.50. A prepurchased day pass costs  $\in$  5.00, and on the bus you pay one euro extra. You can buy prepurchased bus cards in the information office of De Lijn, in the information office in the Concert Hall on 't Zand and in various book shops.

The map at the back of this brochure contains a handy overview of all bus stops. You can obtain more info from: tel. 070/22 02 00



#### Taxis

TAXI RANKS > Markt: tel. 050/33 44 44 Stationsplein: tel. 050/38 46 60

#### How to get to Bruges

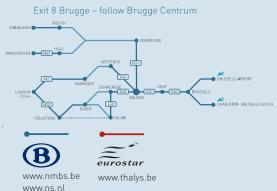
#### > TRAIN EUROSTAR > info and reservation: www.eurostar.com NMBS > info: www.b-rail.be ZEEBRUGGE BRUGGE BRUGGE</

#### » AIRPLANE

Bruges can easily be reached through Charleroi – Brussels South – Airport and Lille Lesquin. NEW! Direct bus between the Bruges train station and Brussels South Charleroi Airport (4 times per day) TICKETS > € 20 (one way) and € 38 (return ticket)

**BOOKINGS >** www.brugge.be/bus or on the spot in the bus

#### » CAR



\* Detailed train, bus and ferry timetables can be obtained from the information offices in the Concert Hall and in the station.

## **Historic sites and places** of interest

lterest	Conzett bridge	02 City gate	🚺 City gate	🚺 Genoese Lodge (Saaihalle)	20 Hof Bladelin		Z Ter Beurze House	25 Bruggemuseum - Koelewei mill	26 City gate	🖬 Gunpowder Tower	28 Burghers' Lodge (State archives)	29 Prinsenhof	30 Proosdij	1 Provincial Palace	32 Bruggemuseum -	Sint-Janshuis mill	33 City gate	Minstrels Guild's Chapel	35 Fish Market	36 Barge bridge	38 Old Toll House	🙆 Dumery Bell	lic or semipublic	dings
OT IN	H10	C5	G11	E7	D7	E9	E7	H4	J7 2	D13	E7	D8	8	E8	9		B9	C8 C8	F9	E13		B11	Publ	build

Administrative Centre	't Brugse Vrije	Exhibition Centre	College of Europe	Courthouse	Meeting Event & Conference C	Old Sint Jan	City Hall	Swimming pool Jan Guilini
6		02	03	07	07		12	15
F8		B10	E9	<u>∞</u>	D10		F9	B6

entre

Choco-Story [chocolate museum]

F7

C10 4 Forum+ [Concertgebouw]

43 Lumina Domestica

F7

Kinepolis Brugge

A14

Bruggemuseum - City Hall

8 L

Our Lady of the Pottery

37 Hospital Museum -

G4

36 Magdalena hall

A11

Bruggemuseum - Belfry

8

ches	Beguinage church	Episcopal Palace	English convent	Episcopal seminary	Basilica of the Holy Blood	Church of the Holy Magdalena	Jerusalem Chapel	Saint Peter's Chapel (United	Protestant Church &	English Church)	Capucins	Military Chapel	[Carthusian Chapel]	Oecuminical Chapel	Discalced Carmelites	Church of our Lady of the Pottery	Welcome Church of Our Lady	Orthodox Chapel	(St Helen and Constantine)	St Anne's Church	St Giles' Church	St Godelieve's Abbey	St Jacob's Church	Saviour's Ca	St Walburgha's Church	Free Evangelical Church	Chapel of Our Lady of the Blind	
ur	€	<b>8</b>	8	8	8	8	6	8		•	8	9		€	<b>2</b>	Ð	€	9	•	9	<b>(</b>	e	€	8	2	8	8	
Ch	D11	D10	H6	64	F9	G10	H7	80 Ш			B10	E9		C6	D6	64	E10	D6		67	F6	B10	D7	D10	F7	E7	B9	

E11

D4

6

# Culture – Museums

D10 01 Bruggemuseum - Archeology

#### intraction or museum Joseph Ryelandt Concert Hall 21 Bruggemuseum - Gruuthuse 19 Entrepôt (Youth and Cultural 18 Diamond Museum Brugge 22 Bruggemuseum - Gezelle 12 Brewery 'Halve Maan' 13 Bruges Concert Hall E10 02 Museum Arentshuis Biekorf Theatre (CC) 20 Groeninge Museum E10 25 Hospital Museum – 10 Bogarden Chapel (Lumière, Cactus) D11 0 Beguine's house Biekorf Library. 14 De Bond (CC) 16 De Republiek 24 Lace Centre De Werf Centre]

C10

A9

Δ7

E11 E11

80 Ш

8 Ш

BIG CITY MAP FOR SALE AT THE INFORMATION OFFICES IN THE CONCERT HALL AND AT THE RAILWAY STATION, STATIONSPLEIN.



K. accessible with assistance

City Archives - Bruggemuseum -

Liberty of Bruges 33 City Theatre (CC)

> E7

35 St George's Archers Guild

31 St Sebastian's Archers Guild 29 Organ Hall [Music Academy]

> 9 8 L

27 Bruggemuseum - Folklore

Η7

08

Memling in Sint-Jan

8

D6

9

Ч7

E10

E10

#### Α

Academiestraat E7 Achiel Van Ackerplein D6 18-Oktoberstraat A10 Adriaan Willaertstraat E7 Albrecht Rodenbachstraat\* H7 Altebijstraat J9 Altebijstraat Annuntiatenstraat F5 Arsenaalstraat E12 Artoisstraat C9 Augustijnenrei E6 Azijnstraat\* D6

#### R

В	
Bakkersstraat	C10
Baliestraat	F5
Balsemboomstraat	18
Balstraat	H
Bapaumestraat	Ľ
Bargeplein	E13
Bargeweg	E13
Baron Jos. Ryelandtstraat	AS
Baron Ruzettelaan	F14
Baron Ruzettepark*	E3
Beaupréstraat	۶L
Beeldenmakersstraat	F10
Beenhouwersstraat	C
Begijnenvest	D12
Begijnhof	D11
Bekeweg	B1
Beursplein	B10
Bevrijdingslaan	A
Biddersstraat	E
Biezenstraat	D
Bilkske	H
Binnenweg*	G
Biskajersplein	F
Blankenbergse Steenweg	A
Blekerijstraat	11
Blekersstraat	G
Blinde-Ezelstraat	F
Bloedput	B
Bloemenstraat	H13
Blokstraat	D!
Boeveriestraat	B10
Bollaardstraat	C8
Boninvest	H11
Boomgaardstraat	G
Boterhuis	D'
Boudewijn Ostenstraat*	F
Boudewijn Ravestraat	F11
Braambergstraat	F
Brandstraat	B
Breidelstraat	E8
Britse Kaai	F
Brugse-Mettenstraat*	J'
Buiten Begijnenvest	C13
Buiten Boeverievest*	B1*
Buiten Boninvest	H1*
Buiten de Dampoort*	H
Buiten de Smedenpoort*	A1(
Buiten Gentpoortvest	G12
Buiten Katelijnevest	F13
Buiten Kazernevest	J
Buiten Kruisvest	le
Buiten Smedenvest*	A
Burg	F8
Burgstraat*	F8

#### С

Calvariebergstraat	F4
Camiel v/d Busschestraat	J14
C. v/d Walle de Ghelckestr.	G14
Carmersstraat	G6
Cesar Gezellestraat	H12
Chartreuseweg*	A14
Colettijnenstraat	E12
Collaert Mansionstraat	F5
Cordoeaniersstraat	E8
Coupure	G9

#### D

Dampoortstraat	J6
Damse Vaart-Zuid	13
Daverlostraat	H12
De Garre*	E8
Delaplacestraat (Julius)	J6
De Tuintjes	J4
Dhoorestraat	113
Diamantslijpersstraat	F10
Dijver	E9
Diksmuidestraat	E3
Dirk Boutsstraat	C4
Dokwerkersstraat	11
Driekoningenweg*	J8

Driekroezenstraat E11 Driezwanenstraat G7 Dudzeelse Steenweg G1 Dweersstraat C9

#### E

Edestraat	J4
Edward De Denestraat*	G13
Eekhoutpoort	F10
Eekhoutstraat	F9
Eiermarkt	E8
Eiland	C12
Elf-Julistraat	D5
Elisabeth Zorghestraat	G6
Emile Cousindok	F1
Emman. De Neckerstraat	B5
Engelsestraat	F7
Engelstraat	G9
Esseboomstraat	18
Eugeen Van Oyestraat	G14
E. van 't Padstraat	H12
Ezelpoort	C5
Ezelstraat	D6

#### F

Filips De Goedelaan	B6
Filips Wielantstraat	H13
Fonteinstraat	B10
Fort Lapin	H2
Freren Fonteinstraat	G9

#### G

0	
Ganzenplein*	H9
Ganzenstraat	H9
Gapaardstraat	G10
Garenmarkt	F10
Garsoenstraat	C11
Geernaartstraat*	E8
Geerolfstraat	F9
Geerwijnstraat	D8
Geldmuntstraat	D8
Generaal Lemanlaan	112
Genthof	F7
Gentpoortstraat	G11
Gentpoortvest	F12
Gerard Davidstraat	Α4
Gerechtshof	18
Gevangenisstraat	F9
Gieterijstraat	C6
Gistelse Steenweg*	A10
Giststraat	D9
Gloribusstraat	C10
Goezeputstraat	D10
Gombertstraat (Nikolaas)	D3
Gotje	G5
Gouden-Boomstraat	B5
Gouden-Handrei	F6
Gouden-Handstraat	F6
Goudsmedenstraat	F10
Graaf Visartpark	B6
Graaf De Mûelenaerelaan	H2
Grauwwerkersstraat	D7
Greinschuurstraat	B9
Groenerei	G8
Groenestraat	C7
Groeninge	E10
Gruuthusestraat	E10
Guido Gezellelaan	B9
Guido Gezelleplein	E10
Guido Gezellewarande*	H7
Gulden-Peerdenstraat	113
Gulden-Vlieslaan	C6
G. Vincke-Dujardinstraat*	Β4

#### ы

11	
Haanstraat	C9
Haarhakkerstraat	H4
Hadewijchstraat	H13
Hallestraat	E9
Hans Memlinglaan	A7
Hauwerstraat	B10
Havenstraat	G2
Heilige-Geeststraat	D10
Helmstraat	D8
Hemelrijk	H5
Hendrik Consciencelaan	B10
Hendrik Waelputstraat	A2
Hertsbergestraat	F8
Hoedenmakersstraat	E6
Hoefi jzerlaan	B8
Hof Sebrechts	C8
Hoogste van Brugge	C10
Hoogstraat	F8
Hoogstuk	H10
Hooistraat	H9

#### Hoornstraat Hortensiastraat H14 Houthulststraat C4 C4 Hugo Losschaertstraat D6 Hugo Verrieststraat Η7 Huidenvettersplein F9 L. leperstraat E8 Ijzerstraat E3 J Jagerstraat\* A14 Jagerstraat\* A14 Jakobijnessenstraat F11 Jakob van Ooststraat E7 James Wealestraat E4 Jan Blockxstraat G12 Jan Boninstraat D6 Jan Breydellaan Jan Miraelstraat Jan Moritoenstraat\* E6 G13 F7 van Evckpleir

зан van сускреент	F7
Jan van Ruusbroecstraat	G13
Jasmijnstraat	H14
Jeruzalemstraat	G7
Joe Englishstraat	A4
Joost de Damhouderstraat	G7
Jozef Suvéestraat	F9
Jozef Wautersstraat*	A14
Julius Delaplacestraat	J6
Julius Dooghelaan	J5
Julius & M. Sabbestraat	F4
J. Van Praetstraat	J1

#### Κ

n
Kalkovenstraat
Kammakersstraat
Kandelaarstraat
Kantwerkersplein*
Kapelstraat
Kardinaal Mercierstraat
Karel Defl oustraat
Karel de Stoutelaan
Karel van Manderstraat
Kartuizerinnenstraat
Kartuizersstraat
Kastanjeboomstraat
Kasteelgeleed
Katelijnestraat
Katelijnevest
Kazernevest
Keersstraat
Kegelschoolstraat
Keizer Karelstraat
Kelkstraat
Kemelstraat
Kersenboomstraat*
Ketsbruggestraat
Kipstraat
Klaverstraat
Kleine H. Geeststraat*
Kleine Hertsbergestraat*
Kleine Hoedenmakersstraat
Kleine Hoedenmakersstraat Kleine Hoefi izerstraat*
Kleine Hoefi jzerstraat*
Kleine Hoefi jzerstraat* Kleine Kuipersstraat
Kleine Hoefi jzerstraat* Kleine Kuipersstraat Kleine Nieuwstraat
Kleine Hoefi jzerstraat* Kleine Kuipersstraat Kleine Nieuwstraat Kleine Sint-Amandsstraat*
Kleine Hoefi jzerstraat* Kleine Kuipersstraat Kleine Nieuwstraat Kleine Sint-Amandsstraat* Kleine Sint-Jansstraat
Kleine Hoefi jzerstraat* Kleine Kuipersstraat Kleine Nieuwstraat Kleine Sint-Amandsstraat* Kleine Sint-Jansstraat Klokstraat
Kleine Hoefi jzerstraat* Kleine Kuipersstraat Kleine Nieuwstraat Kleine Sint-Amandsstraat* Kleine Sint-Jansstraat Klokstraat Kloostermuur
Kleine Hoefi jzerstraat* Kleine Kuipersstraat Kleine Nieuwstraat Kleine Sint-Amandsstraat* Kleine Sint-Jansstraat Klokstraat Kloostermuur Koetelwijk
Kleine Hoefi jzerstraat* Kleine Kuipersstraat Kleine Sint-Amandsstraat* Kleine Sint-Jansstraat Klokstraat Kloostermuur Koetelwijk Koetelwijk Kolenkaai
Kleine Hoefi jzerstraat* Kleine Kuipersstraat Kleine Nieuwstraat Kleine Sint-Amandsstraat* Kleine Sint-Jansstraat Klokstraat Klokstraat Kootelwijk Kotenkwai Kolenkaai Komvest
Kleine Hoefi jzerstraat* Kleine Kuipersstraat Kleine Nieuwstraat Kleine Sint-Amandsstraat* Kleine Sint-Jansstraat Klokstraat Kloostermuur Koetelwijk Kolenkaai Konwest Konfijtstraat
Kleine Hoefi jzerstraat* Kleine Kuipersstraat Kleine Nieuwstraat Kleine Sint-Amandsstraat* Kleine Sint-Jansstraat Klokstraat Klokstraat Kloostermuur Koetelwijk Kolenkaai Komiyastraat Koning Albert I-laan
Kleine Hoefi jzerstraat* Kleine Kuipersstraat Kleine Sint-Amandsstraat* Kleine Sint-Jansstraat Klokstraat Klosstermuur Koetelwijk Kolenkaai Kornyest Koning Albert I-laan Koning Albert I-laan
Kleine Hoefi jzerstraat* Kleine Kuipersstraat Kleine Sint-Amandsstraat* Kleine Sint-Jansstraat Klokstraat Klokstraat Klostermuur Koetelwijk Kolenkaai Komyest Konfijtstraat Koningi Astridpark Koningin Astridpark Koningin Elisabethlaan
Kleine Hoefi jzerstraat* Kleine Kuipersstraat Kleine Sint-Jansstraat Kleine Sint-Jansstraat Kleine Sint-Jansstraat Klokstraat Klokstraat Kooteklwijk Kolenkaai Kontijtstraat Kontijtstraat Koning Albert I-laan Koningin Astridpark Koning Elisabethlaan Koningstraat
Kleine Hoefi jzerstraat* Kleine Kuipersstraat Kleine Nieuwstraat Kleine Sint-Amandsstraat* Kleine Sint-Jansstraat Kloostermuur Kootelwijk Kolenkaai Koning Kleert I-laan Koning Albert I-laan Koning Atridpark Koning Elisabethlaan Koning Straat Koolpstraat
Kleine Hoefi jzerstraat* Kleine Kuipersstraat Kleine Sint-Amandsstraat* Kleine Sint-Jansstraat Klokstraat Klokstraat Kootelwijk Kolenkaai Kornyest Koning Albert I-laan Koning Albert I-laan Koning Albert I-laan Koning Straat Kooning stradpark Kooligstraat Koolkarkse Steenweg
Kleine Hoefi jzerstraat* Kleine Kuipersstraat Kleine Nieuwstraat Kleine Sint-Amandsstraat* Kloine Sint-Jansstraat Klokstraat Klokstraat Klokstraat Konekaai Kornyest Koning Albert I-laan Koning Albert I-laan Koning Alstridpark Koning triabaethlaan Koningstraat Koolkerkse Steenweg Koolstuk
Kleine Hoefi jzerstraat* Kleine Kuipersstraat Kleine Sint-Jansstraat Kleine Sint-Jansstraat Klokstraat Klokstraat Kootelwijk Kotelwijk Kolenkaai Komigi Albert I-laan Koningi Astridpark Koningin Astridpark Koningin Elisabethlaan Koningstraat Koolerkas Steenweg Koolstuk Koopmansstraat
Kleine Hoefi jzerstraat* Kleine Kuipersstraat Kleine Sint-Amandsstraat* Kleine Sint-Amandsstraat* Kleine Sint-Jansstraat Kloestermuur Koatelwijk Koolenkaai Koning Albert I-laan Koningin Astridpark Koningin Elisabethlaan Koningstraat Koolbrandersstraat Koolkerkse Steenweg Koolkerkse Steenweg Koolkerkse Steenweg Kooptaat
Kleine Hoefi jzerstraat* Kleine Kuipersstraat Kleine Sint-Amandsstraat* Kleine Sint-Jansstraat Klokstraat Klokstraat Kootekwijk Kolenkaai Kornyest Koning Klert I-laan Koning Albert I-laan Koning Albert I-laan Koning Klert I-laan Koning Straat Kootbrandersstraat Kootbrandersstraat Kootstuk Kooptraat Kootstuk Kooptraat Koote Blekersstraat*
Kleine Hoefi jzerstraat* Kleine Kuipersstraat Kleine Nieuwstraat Kleine Sint-Amandsstraat* Kleine Sint-Jansstraat Klokstraat Klostermuur Koetelwijk Kolenkaai Kornyest Koning Abert I-laan Koning Abert I-laan Koning Abert I-laan Koning atsridpark Koning traat Koolkerkse Steenweg Koolstuk Koopmansstraat Kopte Bekersstraat* Korte Bekersstraat*
Kleine Hoefi jzerstraat* Kleine Kuipersstraat Kleine Sint-Jansstraat Kleine Sint-Jansstraat Klostraat Klostermuur Koetelwijk Kolenkaai Komigi Astridpark Koningin Astridpark Koningin Astridpark Koningin Astridpark Koningin Elisabethlaan Koningstraat Koolstuk Koolstuk Koopmansstraat Korte Blekersstraat* Korte Raamstraat*
Kleine Hoefi jzerstraat* Kleine Kuipersstraat Kleine Sint-Jansstraat Kleine Sint-Jansstraat Klokstraat Klokstraat Kootermuur Koetelwijk Koolenkaai Kornigi Katidpark Koningin Astridpark Koningin Elisabethlaan Koningstraat Koolbrandersstraat Koolbrandersstraat Koolstuk Kooptanatstraat Kopstraat Kopstraat Korte Blekersstraat* Korte Riddersstraat Korte Rijkepijndersstraat*
Kleine Hoefi jzerstraat* Kleine Kuipersstraat Kleine Sint-Amandsstraat* Kleine Sint-Jansstraat Klokstraat Klokstraat Klokstraat Koning Klextika Koning Klextika Koning Klextika Koning Klextika Koning Klextika Koning Klextika Koning Klextika Kooltarak Kooltarak Kooltarak Kooltarak Kooltarak Kooltarak Kooteraat Kooteraat Korte Blekersstraat Korte Riddersstraat Korte Riddersstraat Korte Riddersstraat Korte Riddersstraat
Kleine Hoefi jzerstraat* Kleine Kuipersstraat Kleine Sint-Jansstraat Kleine Sint-Jansstraat Klokstraat Klokstraat Kootermuur Koetelwijk Koolenkaai Kornigi Katidpark Koningin Astridpark Koningin Elisabethlaan Koningstraat Koolbrandersstraat Koolbrandersstraat Koolstuk Kooptanatstraat Kopstraat Kopstraat Korte Blekersstraat* Korte Riddersstraat Korte Rijkepijndersstraat*
Kleine Hoefi jzerstraat* Kleine Kuipersstraat Kleine Sint-Amandsstraat* Kleine Sint-Jansstraat Klokstraat Klokstraat Klokstraat Koning Klextika Koning Klextika Koning Klextika Koning Klextika Koning Klextika Koning Klextika Koning Klextika Kooltarak Kooltarak Kooltarak Kooltarak Kooltarak Kooltarak Kooteraat Kooteraat Korte Blekersstraat Korte Riddersstraat Korte Riddersstraat Korte Riddersstraat Korte Riddersstraat
Kleine Hoefi jzerstraat* Kleine Kuipersstraat Kleine Nieuwstraat Kleine Sint-Amandsstraat* Kleine Sint-Jansstraat Klokstraat Klokstraat Kostermuur Koetelwijk Kolenkaai Kornwest Koning Albert I-laan Koning Albert I-laan Koning Albert I-laan Koning Albert I-laan Koning Albert I-laan Koning Isabethlaan Koning Straat Koolkerkse Steenweg Koolstuk Koopanasstraat Korte Blekersstraat* Korte Riddersstraat Korte Riddersstraat Korte Riddersstraat* Korte Riddersstraat* Korte Riddersstraat* Korte Riddersstraat* Korte Riddersstraat* Korte Riddersstraat* Korte Riddersstraat* Korte Riddersstraat*
Kleine Hoefi jzerstraat* Kleine Kuipersstraat Kleine Nieuwstraat Kleine Sint-Amandsstraat* Kleine Sint-Jansstraat Klokstraat Klokstraat Klokstraat Konteslwijk Kolenkaai Kornyest Koningi Atsridpark Koningi Atsridpark Koningin Atsridpark Koningin Atsridpark Koningin Atsridpark Koningin Statat Koningistraat Koolkerkse Steenweg Koolstuk Koopmansstraat Korte Riekersstraat* Korte Riekersstraat* Korte Rijkepindersstraat* Korte Rijkepindersstraat* Korte Rijkepindersstraat* Korte Speelmansstraat*

Kraanplein
Kraanrei*
Krakeleweg
Kreupelenstraat
Krom Genthof
Krommestraat
Kroonstraat
Kruisboogstraat*
Kruisvest
Kruitenbergstraat
Kuipersstraat
Kwekersstraat
L
Lane
Lange Raamstraat
Langerei
Langestraat
Lange Vesting

_auwerstraat	A5
De Potterstraat	J1
_eemputstraat	B9
_eestenburg	H4
_eeuwstraat	D7
_effi ngestraat	G8
_eliestraat	H14
_endestraat	D10
_eo van Geluwestraat	A2
_eopold I-laan	A5
_eopold II-laan	C3
_oppemstraat	E9
_ouis Coiseaukaai	G1
_uikstraat	D3

#### Μ

A8

D6 Β9 G8 H7 E5

C4 Α4

A6

J5 E9

J6 E10

В1

E12

E12 19 E8 В9

B6

F8

D9

H8

E7 D5

D10

G8 t\* E6 C9 C8 F5

E8

B8

B10

J5 H2

C3

E3 19

A13

G10 D4 F7

D10 I2 J5

18

D8

G7

F6 F7

H6 H6

G7

H6 J4

C10

E7

D8

F10

Kortewinkel Korte Zilverstraat

Koudemarkt

Maagdendal	E5
Maagdenstraat	B10
Maalse Steenweg	J8
Magdalenastraat	A11
Mallebergplaats	F8
Marcus Laurinstraat	J6
Mariastraat	E10
Maria van Bourgondiëlaan	Α6
Markt	E8
Meestraat	F8
Middelburgstraat*	F8
Minderbroedersstraat	G9
Minneboplein*	G8
Minnewater	E12
Moerkerkestraat	H9
Moerkerkse Steenweg	J7
Moerstraat	D8
Molenmeers	G8
Mortierstraat	C8
Muntplein-Muntpoort	D8
Muur Der Doodgeschotenen'	* I8

#### Ν

Naaldenstraat	D7
Neststraat	C8
Nieuwe Gentweg	F10
Nieuwstraat	E9
Nijverheidsstraat	110
Niklaas Desparsstraat	E8
Nikolaas Gombertstraat	D3
Noord-Gistelhof	E6
Noordstraat	E11
Noordzandstraat	D9
Noorweegse Kaai	13

#### 0

Oliebaan	H5
0L Vrouwekerkhof-Zuid*	E10
Ontvangersstraat	D8
Oostendse Steenweg	A1
Oosterlingenplein	F7
Oost-Gistelhof	F6
Oostmeers	D11
Oost-Proosse	Η4
Oranjeboomstraat*	D10
Oude Burg	E9
Oude Gentweg	F11
Oude Zak	C7
Oude Zomerstraat*	E9
D	
Р	
Paalstraat	B9
Palmstraat	D8
't Pand	F10
Pandreitje	F9
Pannebekestraat	11
Paradijsstraat	14
Park	G9
Past. Van Haecke plantsoen*	C6

Pater Damiaanstraat C7

Pathoekeweg	D1
Paul Delvauxstraat	J1
Peerdenstraat	G8
Peperstraat	H7
Peter Benoitlaan	A7
Peterseliestraat	H5
Philipstockstraat	E8
Pieter Pourbusstraat	E7
Pijpersstraat	D10
Pleinstraat	B1
Poitevinstraat	D6
Potentestraat	A1
Pottenmakersstraat	D7
Potterierei	G4
Predikherenrei	H9
Predikherenstraat	G8
Prinsenhof	D8

G8 S

Prins Albertstraat J8 Prof. Dr. J. Sebrechtsstraat D12

#### R

E7

E7

E1

Β9

F6

G2

B4

112

16

G9 E8

18

В9

F6

G4

H8

Δ9

Raamstraat	D6
Riddersstraat	F8
Rijkepijndersstraat	G6
Rijselstraat	A14
Robijnstraat	E7
Rode-Haanstraat	E7
Rodestraat	H7
Rolweg	H6
Rond den Heerdstraat	B1
Ronsaardbekestraat	H1
Roompotstraat	B7
Ropeerdstraat	G6
Rozemarijnstraat*	E8
Rozendal	C6
Rozenstraat	H14
Rozenhoedkaai	F9
Rubenslaan	H13
Rustenburgstraat	A3

S

3	
Sasplein	H3
Schaarstraat	G10
Scheepsdalelaan	B4
Schottinnenstraat*	F6
	B8
Schouwvegersstraat	
Schrijnwerkersstraat*	F7
Schrijversstraat	E6
Schuttersstraat*	D6
's-Gravenstraat	G3
Simon Stevinplein	D9
	A10
Sint-Amandsstraat	D8
Sint-Annakerkstraat	G7
Sint-Annaplein*	G7
Sint-Annarei	G7
Sint-Brunostraat	18
Sint-Claradreef	E4
Sint-Clarastraat	E5
Sint-Gillisdorpstraat*	F5
Sint-Gilliskerkhof	F6
Sint-Gilliskerkstraat	F6
Sint-Gilliskoorstraat	F6
Sint-Godelievedreef	J3
Sint-Jakobsplein*	D7
Sint-Jakobsstraat	D8
	C10
Sint-Jansdreef	A8
Sint-Jansplein	F8
Sint-Jansstraat	F7
Sint-Jorisstraat	E6
Sint-Jozefsplein	H1
	G14
Sint-Maartensbilk	B10
Sint-Maartensplein*	F7
Sint-Niklaasstraat	E9
Sint-Obrechtsstraat	C11
Sint-Pietersgroenestraat	C1
Sint-Pieterskaai	C3
Sint-Pietersnoordstraat	B1
Sint-Pieterszuidstraat	C1
	D10
Sint-Salvatorskoorstraat	D9
	F8
Sint-Walburgastraat	
Slachthuisstraat	B2
Sledestraat*	D6
Sluisstraat	F1
Smedenstraat	B9
Snaggaardstraat	H6
Spaanse Loskaai	E6
Spanjaardstraat	E7
Speelmansrei	C9
Speelmansstraat	H6
Speelpleinlaan	J10
Spiegelrei	F7

Spinolarei	F7
Spoorwegstraat	B14
Sportstraat	J5
Stalijzerstraat	G10
Stationslaan	A11
Stationsplein	C13
Steenhouwersdijk	F9
Steenkaai	A3
Steenstraat	D9
Sterstraat	F6
Stijn Streuvelsstraat	17
Stoelstraat	17
Stokersstraat	G4
Stoofstraat	E10
Strostraat	G7
Sulferbergstraat	E12
т	
Ter Pannestraat	E3
Teachadas	01/

#### Ter Lake G14 Ter Looigemweg H1 Timmermansstraat H8 F6 Torenbrug\* Torhoutse Steenweg\* Torenbrug\* A10 Iorhoutse Steenweg\* Allu Tornooistraat\* B5 Tuinistraat J5 Tuinistraat H14 Twijnstraat F8 't Zand C9 't Zweerd\* G9

#### V

Vaartstraat	D2
Van Arteveldestraat	D1
Van Steenestraat	113
Van Voldenstraat	B11
Veemarktstraat	C2
Veldmaarschalk Fochstr.	D4
Veldstraat	A14
Venkelstraat	H7
Verbrand Nieuwland	H8
Verversdijk	G7
Vestingstraat	F13
Violierstraat	G10
Vismarkt	F9
Visspaanstraat	F12
Vizierstraat	H10
Vlamingdam	E5
Vlamingstraat	E8
Vrijdagmarkt	C10
Vrijheidstraat	G14
Vuldersreitje	17
Vuldersstraat	H8

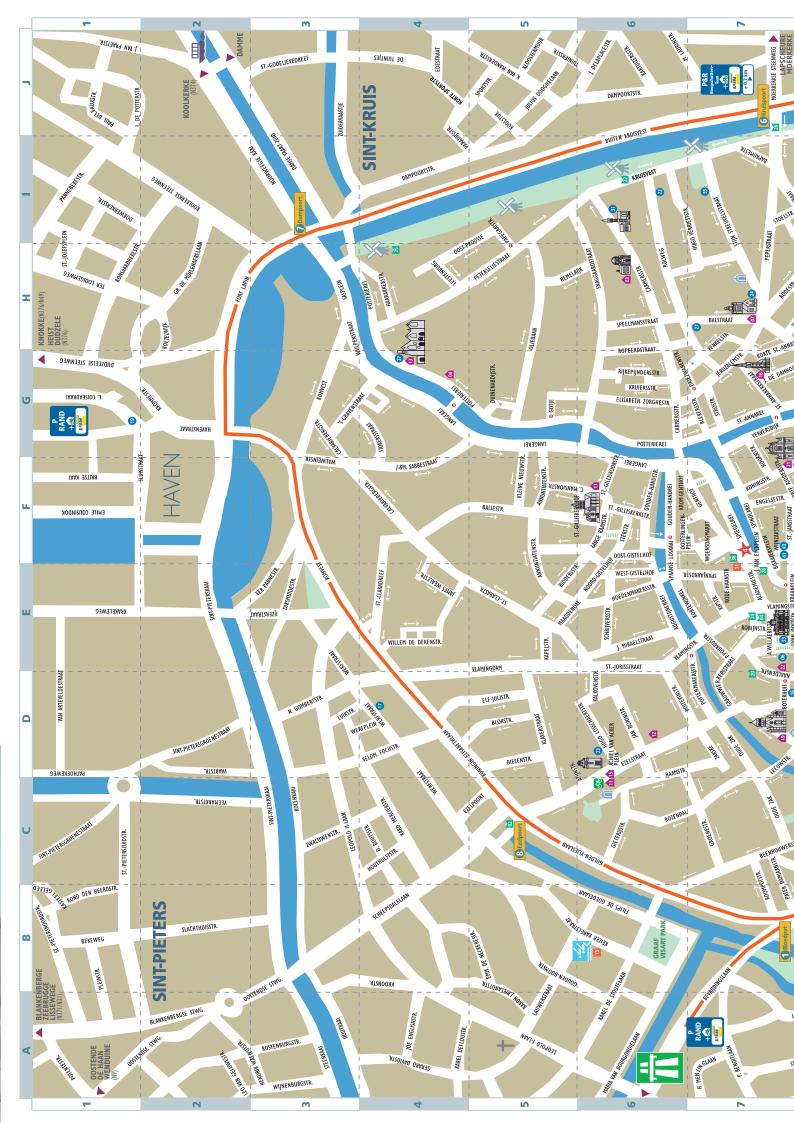
#### W

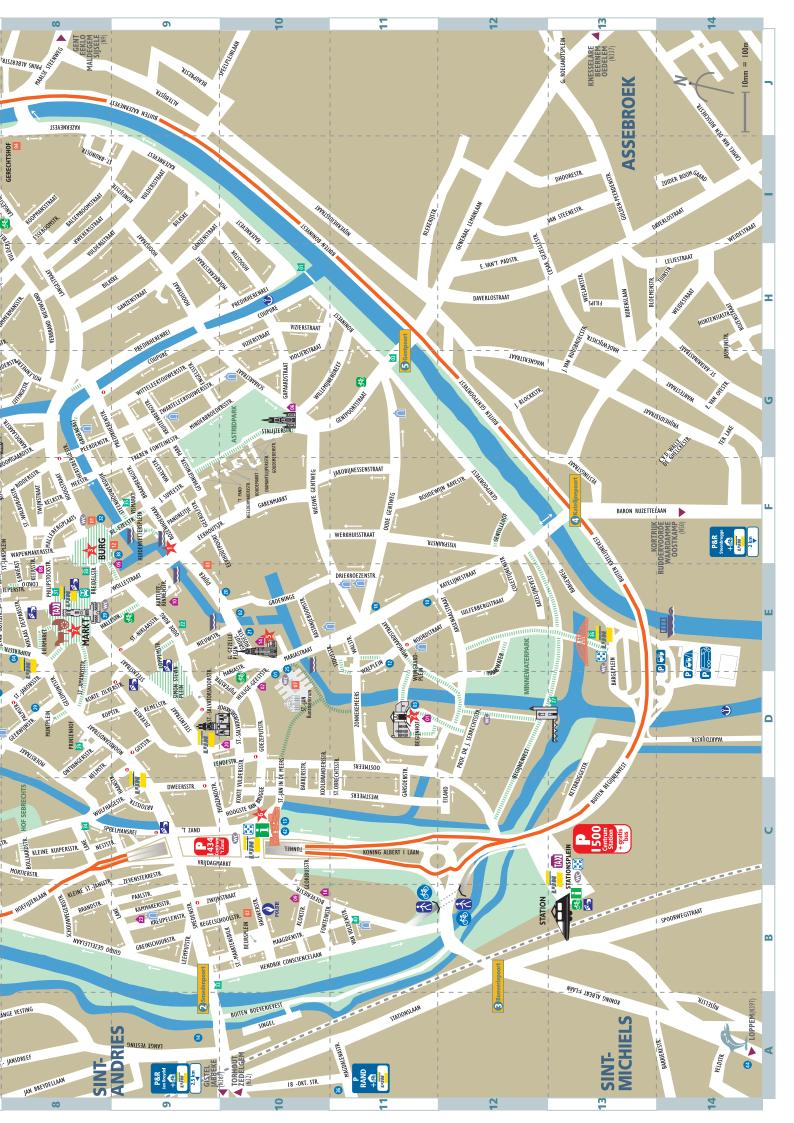
Waalsestraat	F9
Wagnerstraat	G12
Walplein	E11
Walstraat	E11
Walweinstraat	F3
Wantestraat	G14
Wapenmakersstraat	F8
Weidestraat	H14
Werfplein	D4
Werfstraat	D4
Werkhuisstraat	F11
West-Gistelhof	E6
Westmeers	C11
Wevershof*	D11
Wijnenburgstraat	A3
Wijngaardplein	D11
Wijngaardstraat	E11
Wijnzakstraat	F7
Willemijnendreef	G11
Witteleertouwersstraat	G9
Woensdagmarkt	F7
Wollestraat	E9
Wulfhagestraat	C8
Wulpenstraat	H3

#### Ζ

Zakske	D7
Zandstraat*	A10
Zevensterrestraat	C9
Zilverstraat	D9
Zonnekemeers	D11
Zuidervaartje	J3
Zuidzandstraat	C9
Zeger Van Malestraat*	A6
Zuider Boomgaard	114
Zwaluwenstraat	C3
Zwarteleertouwersstraat	G9
Zwijnstraat	B9

(\*not indicated on the map)







#### contact

Toerisme Brugge PO Box 744, B-8000 Brugge T. +32 (0)50 44 46 46 F. +32 (0)50 44 46 45 toerisme@brugge.be www.brugge.be

#### On-site tourist information point

1 Concertgebouw, 't Zand Daily from 10.00 a.m. to 6.00 p.m. (Thursday to 8.00 p.m.)

Railway Station, Stationsplein Tuesday to Saturday inclusive from 9.30 a.m. to 5.00 p.m. Extended opening times during 2008 (certain conditions apply)

This is a publication of Toerisme Brugge.

Concept & design: d-Artagnan Translation: Paul Janssens NV Print: Graphic Group Vandamme Photography: Jan Darthet, Danïel Devoldere, cel fotografie Stad Brugge, Musea Brugge, Michel Decleer, Jean Godecharle, Daniël de Kievith, Westtoer Cartography: Johan Mahieu Copywriting: Sophie Allegaert Editing: Joke Simoen, Liesbet Cartreul Responsible Editor: Dieter Dewulf, PO Box 744, B-8000 Brugge

December 2007 Subject to alteration

